



The EcoVeg approach in the Americas: U.S., Canadian and International Vegetation Classifications

Don Faber-Langendoen*, Ken Baldwin, Robert K. Peet, Del Meidinger, Este Muldavin, Todd Keeler-Wolf & Carmen Josse

Abstract

The purpose of the EcoVeg classification approach is to describe the diversity of terrestrial ecosystems across the globe and inform decisions about conservation and resource management. The approach provides the scientific basis for the U.S. National Vegetation Classification, Canadian National Vegetation Classification and NatureServe's International Vegetation Classification, and has encouraged international and national collaborations elsewhere in the Americas. The approach is global, but most advanced in the western hemisphere, especially the U.S. and Canada. EcoVeg provides a consistent thematic framework to support extensive vegetation mapping across the U.S. and Latin America. The approach provides an 8-level hierarchy for natural types, with three upper (formation) levels, three mid (physiognomic-biogeographic-floristic) levels and 2 lower (floristic) levels, and a separate 8-level hierarchy for cultural types. Types are maintained through a review board to ensure consistent definition. All protocols use the best available scientific information, including plot data and secondary sources. Preferred plot sizes typically range from 0.01 to 0.1 ha (to 1.0 ha in tropical vegetation). Plot data include full species lists by strata with cover values, and supporting environmental and site data. The classification approach meets the need for a dynamic, 8- level catalog of types for all existing vegetation. The open, peer-review model allows for ongoing improvement by ecologists, while always providing comprehensive versions for users. Use of the best available scientific information ensures that the legacy of previous classification efforts is fully incorporated. Limitations include somewhat complicated names for types, limited availability of comprehensive plot data sets, and sparse testing beyond the Americas and Africa. The conservation or at-risk status of macrogroups, groups and associations are evaluated using both the IUCN Red List of Ecosystems and NatureServe Conservation Status Assessment protocols.

Keywords: biogeography; cultural vegetation; ecosystem; floristics; growth form; natural vegetation; ruderal vegetation; novel ecosystem; vegetation type; ecological classification.

Nomenclature: Scientific names in the text follow Flora North America (1997–2016), but see additional details in the section on Preparation of Plot data.

Abbreviations: CNVC = Canadian National Vegetation Classification; IVC = International Vegetation Classification; USNVC = United States National Vegetation Classification.

Submitted: 8 October 2016; first decision: 11 December 2016; accepted: 27 February 2017

Co-ordinating Editor: John Hunter

Introduction

The implications of global change for biodiversity, ecological processes and ecosystem services are profound, even as historic natural systems are replaced by novel and cultural ecosystems. A paramount need for assessing these alterations is an ecosystem classification based on vegetation that builds on the scientific and practical legacies of previous approaches, is operable at multiple thematic, spatial and temporal scales of resolution, is flexible yet rigorous in the data sources used to develop and revise vegetation types, and maintains an authoritative, peer-reviewed and dynamic set of types available to all users, thereby facilitating its use by a wide variety of practition-

^{*}Corresponding author's address: NatureServe, Conservation Science Division, Arlington, VA, United States; don_faber-langendoen@ natureserve.org. Complete addresses of all authors can be found at the bottom of the paper.

ers. The EcoVeg approach was developed to address these needs (Faber-Langendoen et al. 2014). Its development started in the early 2000s through a collaboration among ecologists in federal, state and provincial government agencies, non-profit organizations and academic institutions in the U.S., Canada and Latin America. It now provides the scientific basis for the U.S. National Vegetation Classification (USNVC), Canadian National Vegetation Classification (CNVC), and NatureServe's International Vegetation Classification (IVC), and it has supported national and continental classifications elsewhere in the Americas and beyond. Here we summarize the USNVC, CNVC and IVC as developed to date, and make recommendations for the implementation of the EcoVeg approach to address the multiple challenges of maintaining the resilience and adaptive capacity of natural ecosystems in the face of rapid environmental change.

The EcoVeg approach

Purpose

The primary purpose of the EcoVeg approach is to provide a consistent, systematic, and authoritative description and classification of ecosystems, based primarily on vegetation patterns and their relationships with ecological, biogeographic, dynamic, and human processes. Classifications based on this approach play an important role, not only in applied research, but also in coordinating information on vegetation across multiple agencies, partners, and land ownerships to support management. These classifications describe vegetation types from multiple sources of data (e.g., secondary literature, as well as primary plot data), and are used to establish baseline knowledge of ecosystems (e.g., complete inventories, documentation of the diversity of ecosystems), and inform assessment, monitoring and mapping programs. Furthermore, the data gathered to support the classifications (including field plot descriptions, inventories, and mapping) provides place-based information critical to the conservation, management and restoration of ecosystems across the world.

Scope

The USNVC and IVC classify all existing vegetation, both cultural and natural, from global to local scales, using standardized criteria and terminology. The mandate of the CNVC is to classify the natural and semi-natural vegetation of Canada. In the U.S., aquatic vegetation may be integrated with other factors as part of classification standards for freshwater lake and river (Cowardin et al. 1979) or marine (Coastal and Marine Ecological Classification Standard) ecosystems (FGDC 2012).

History

The USNVC arose in the middle 1990s when conservation, academic and government agency personnel recognized that the application of many disparate classification systems for describing the same natural resources was hindering achievement of applied research, conservation and land-management goals. Among U.S. agencies, the need was particularly urgent at the federal level, because multiple federal agencies manage extensive lands across multiple states (Fig. 1). The United States government created the Federal Geographic Data Committee (FGDC) with various subcommittees to formulate national standards that would ensure greater efficiency and inter-agency communication; one such subcommittee was established for vegetation. The charges to the FGDC Vegetation Subcommittee (which included representatives from federal government agencies, NatureServe, and the Ecological Society of America) were to: 1) define and adopt standards for vegetation data collection and analysis, 2) facilitate inter-agency collaboration and product consistency, 3) foster accuracy, consistency, and clarity in the structure, labelling, definition and application of a systematic vegetation classification for the U.S., 4) establish a national set of standards for classifying existing vegetation, 5) develop minimum metadata requirements, and 6) collaborate between state, federal and international efforts. In 1994, nearly simultaneously with establishment of the FGDC vegetation subcommittee, a partnership was developed in the form of the Vegetation Panel of the Ecological Society of America (ESA). The Panel included representatives of the academic community, government agencies and NatureServe, all of whom shared a common vision for development of a widely applicable vegetation classification for the country. Among the most significant products of the collaboration between the Panel and FGDC was the creation of formal FGDC standards for the USNVC (FGDC 2008 Jennings et al. 2009). The FGDC Vegetation Subcommittee and the ESA Panel continue to collaborate, with FGDC overseeing standards and implementation, and the Panel providing guidance, as well as a peer-review process for revisions (Franklin et al. 2012).

The CNVC was launched in 2000 as an inter-jurisdictional (i.e., subnational provinces and territories) initiative to provide a standardized vegetation classification for Canada. In 2008 the CNVC Technical Committee opted to test the newly developed hierarchical standard of the USNVC (FGDC 2008) as an organizing framework for the Canadian classification. Over time, it was decided that the USNVC hierarchy (with some modifications) would be adopted for the CNVC, in part to facilitate communication of ecological information with neighboring U.S. jurisdictions. The CNVC partnership comprises approximately 20 international, federal, pro-

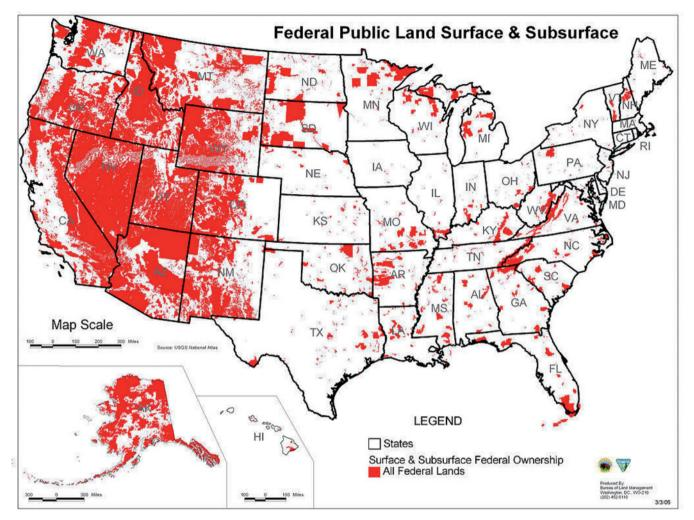


Fig. 1. Federal land ownership in the United States. A major driver of support for the USNVC as a federal standard (FGDC 2008) was the need for sharing information on vegetation across land managed by federal agencies. See also Table 2.

vincial, territorial governmental and non-governmental agencies who have contributed data, expertise and/or money towards the development of the CNVC. Most subnational jurisdictions in Canada have hierarchical ecological classifications, at least for forests (e.g., BECWeb 2016; McLaughlan et al. 2010; MRNQ 2002+; OMNR 2009), that are applied in land and natural resource management within their boundaries. These classifications are consistent within each jurisdiction, but they do not communicate across borders. The goal of the CNVC is to provide a national, ecologically sound classification of Canadian vegetation that crosswalks existing provincial/territorial classifications between jurisdictions using standardized principles, definitions and nomenclature. All provincial/territorial classifications have a plant community level that approximates the association-level of the EcoVeg hierarchy. This is the level at which the subnational classifications are crosswalked within the CNVC structure. In many cases, the recently confirmed national protocols of the CNVC inform development or

revision of subnational classifications (e.g., Environment Yukon 2016; Uhlig et al. 2016).

The IVC was developed by NatureServe and partners, in conjunction with the USNVC, to help conserve and manage ecosystems in states, provinces and countries in the Americas that are part of the Natural Heritage Network (Fig. 2) (Grossman et al. 1998). Initially, the IVC and USNVC adopted the existing international structure of UNESCO (1973) for their classifications. Initial applications of the UNESCO-based hierarchy in the U.S. were challenged by the lack of "mid-scale" units in its hierarchical structure, leading in part to development of alternative classifications for use in ecosystem inventory (Comer et al. 2003; Josse et al. 2003). When the USNVC partners agreed in 2003 to undertake a revision to the US-NVC, an international approach was reconfirmed, reflecting the goals of incorporating global classification concepts and avoiding artificial differences resulting from national perspectives. The emphasis was on the natural structuring of vegetation world-wide, relying on the



Fig. 2. NatureServe and its Network of Member Programs across the Americas (as of Sept 1, 2016). The EcoVeg approach was partly driven by the need for NatureServe and the Network to have consistent biodiversity classifications (green = jurisdiction is a member program, white = currently not a member program). Currently, the ecosystem classifications include the International Vegetation Classification (which covers all of the Americas and beyond), as well as national classifications, especially the U.S. National Vegetation Classification and the Canadian National Vegetation Classification. NatureServe is currently working to make these classifications available in database format to all member programs.

combined physiognomic-structural, floristic and ecological components of vegetation. To this end, the partners agreed to form a Hierarchy Revisions Working Group (HRWG) sponsored by FGDC. The work of the HRWG progressed in two phases. In the first phase, from 2003– 2008, the HRWG provided input for revision of the US-NVC standard (FGDC 2008) and development of the CNVC standard. In the second phase, from 2010–2013, the HRWG formulated the EcoVeg approach (Faber-Langendoen et al. 2014) and produced global descriptions for all formation types (Faber-Langendoen et al. 2016).

Achievements

The EcoVeg approach builds on the traditional physiognomic-floristic-ecological classifications that have been developed over many years (e.g., Rübel 1930 in Shimwell 1971; Whittaker 1962; Beard 1973; Borhidi 1991; Brown et al. 1998). These perspectives also share a central philosophy with floristic-ecological approaches, such as the Braun-Blanquet approach (Becking 1957; Westhoff & van der Maarel 1973; Dengler et al. 2008), and the biogeoclimatic approach (Pojar et al. 1987); namely, that vegetation types should be constructed in the context of ecological, dynamic, and biogeographic considerations. The EcoVeg approach integrates these considerations for all vegetation types at multiple thematic scales.

The most important objectives and achievements of the EcoVeg approach, working through the CNVC, US-NVC, and IVC, are the following:

- Define and describe the full range of existing vegetation patterns, including both cultural (planted and dominated by human processes) and natural (spontaneously formed and dominated by ecological processes), using standardized criteria and terminology.
- Define and describe vegetation types at multiple thematic scales, from broad formations (biomes) to finescale associations (biotopes).
- Guide inventory and mapping of vegetation and ecosystem patterns within and across ecological sites, landscapes and ecoregions. In combination with the NatureServe Terrestrial Ecological Systems classification (Comer et al. 2003; Josse et al. 2003), the EcoVeg approach has provided maps of types at the group or macrogroup level and above for the U.S., South America and Africa, and parts of Canada. The geographic distribution of all major grassland divisions around the globe is now available (Dixon et al. 2014). Many of North America's most significant natural areas (National, State, Provincial, or Regional parks, wildlife refuges, etc.) are mapped using the alliance or association levels (e.g., see http://science.nature.nps.gov/im/ inventory/veg/products.cfm). The CNVC underlies a new map of vegetation zones for Canada (CNVC 2016a).
- Support the documentation of conservation status and trends of vegetation and ecosystems (e.g., trends in extent, trends in condition). The at-risk status of macrogroups and terrestrial ecological systems in the western Hemisphere is being assessed as part of the IUCN red list of ecosystems effort (Keith et al. 2013; Comer et al. in prep), and complements the global and state/ provincial assessments of at-risk associations in the U.S. (e.g., Grossman et al. 1998; Gawler & Cutko 2010; Marriott et al. 2016) and Canada (e.g. Henson & Bakowsky 2014; B.C. Conservation Data Centre 2016). Macrogroups are one suggested level of ecosystem type when assessing threatened ecosystems for

inclusion in the new Key Biodiversity Areas Standard (IUCN 2016).

- Facilitate the interpretation of long-term change in vegetation, by providing vegetation types defined by both growth forms (formations) and by large biogeographic scales of species patterns (division, macrogroup) that can be traced historically in the paleoecological record (Delcourt & Delcourt 1987; Barnosky et al. 2017).
- Provide a structure to monitor real-time ecosystem responses to invasive species, land use, and climate change.
- Synthesize ecological knowledge at various spatial and thematic scales to inform sustainable development.
- Rely on a well-structured peer review process that facilitates ongoing improvement of subnational, national and international classifications. The outcome is a set of dynamic classifications that are made available on a regular basis to meet emerging research and management needs.
- Facilitate compilation of plot data in standardized formats for future analysis (e.g. Peet et al. 2012).
- Provide frameworks for national or subnational classifications.

Applications of the approach

Scope

The USNVC covers all natural and cultural vegetation types found in the U.S., including the states and territories. Types are described based on their range-wide characteristics. In the lower 48 states, known natural types across all eight hierarchical levels have been described, largely through an extended literature synthesis, but with ongoing updates as plot data analyses are completed (Table 1); however, ruderal types are not well developed. In Alaska, Hawaii, and the Caribbean, types have been developed to the group level, but alliances and associations are largely incomplete or not yet peer reviewed. Throughout the U.S., cultural types at mid and lower levels are not well defined and largely undescribed.

The long-term goal for the CNVC is to develop a classification for all the natural and semi-natural vegetation in Canada. Currently, the upper levels of the hierarchy characterize all vegetation in Canada, but the focus to date at the lower levels has been on forested vegetation. The classification of boreal forests at all hierarchical levels is mostly complete, based on extensive plot data over most of Canada. Considerable progress has been achieved in classification of temperate forests, particularly in western Canada. Regional gaps exist in the forest classification data, particularly in northern Canada. Thematic data gaps are significant for non-treed vegetation that has not been the subject of formal classification programs by the **Table 1.** Current degree of completeness for natural vegetation types within the Americas. Numbers of types for each level of the hierarchy are shown for the U.S., Canada, and across the Americas, as of Sept 1, 2016. The IVC-Americas includes all units currently reported by NatureServe for Canada, continental U.S. (excluding Hawaii and the territories of American Samoa, Guam, and Mariana Islands), Caribbean (including Puerto Rico and Virgin Islands), Central America, and South America. See Supplement S4 for list of vegetation types down to macrogroup.

Level	USNVC (50 states & territories)	USNVC (continental 49 states)	CNVC	IVC North America (Canada, U.S.)	IVC Latin America	IVC Americas
Formation Class	6	6	6	6	6	6
Formation Subclass	15	11	13	11	13	13
Formation	32	27	22	27	29	34
Division	69	57	36	57	121	140
Macrogroup	183	155	60 ²	156	292	375
Group	426	391	30 ³	410	~728	10594
Alliance	1263 ¹	1263 ¹	53 ³	TBD	TBD	TBD
Association	6168 ¹	6168 ¹	214 ³	TBD	TBD	TBD

¹ includes only types in lower 48 states.

² includes zonal forest, Great Plains grassland, and alpine and subalpine macrogroups, and all azonal macrogroups in Canada; excludes ruderal, aquatic and non-zonal upland types.

³ includes only boreal and Vancouverian forest types.

⁴ based on 617 Ecological System types for South America (Josse et al. 2003). Ecological System types are equivalent to or somewhat finer than IVC groups.

provinces and territories. Methods for confirming types that are not derived from primary plot data have not been developed yet. Table 1 provides a summary of the types presently confirmed for Canada.

The IVC is global in scope for all natural and cultural

vegetation types, but cultural types have only been de-

scribed for the top three formation levels (Faber-Lan-

gendoen et al. 2016). Global descriptions are also com-

plete for the top three natural formation levels (Faber-Langendoen et al. 2016). Descriptions are complete for

natural divisions and macrogroups for a number of con-

tinents, including North America, South America, and

Africa. The IVC hierarchy was used to integrate classification concepts across the African continent for subse-

quent application to ecosystem mapping (Savre et al.

2013). In South America, concepts for group types are

approximated through a crosswalk to the closely related

"terrestrial ecological system" types developed by Na-

tureServe (terrestrial ecological systems are mid-scale types based on aggregating associations using spatialecological relationships (Josse et al. 2003; Table 1)). Alliance and association descriptions are only available for

North America where they are largely complete (for

natural types) across the lower 48 states of the U.S. and

partly complete in Canada (but still in the process of

harmonization with the CNVC for temperate forest and

non-forested types).

Subnational, national and international collaboration

The CNVC and USNVC are national implementations of the EcoVeg approach, which overlap with the IVC. The EcoVeg approach is also broadly compatible with the Braun-Blanquet approach at the four mid and lower levels of the hierarchy, with the association and alliance concepts being relatively similar, especially for the US-NVC.

Within the U.S. and Canada, the national classifications have been developed as part of a strong collaboration with subnational state and provincial/territorial partners. Some states and provinces have directly, or through similar approaches, published a subset of the national classifications, or derivatives thereof, for their jurisdiction, at either the association or the alliance level (e.g., Hoagland 2000; Sawyer et al. 2009; Gawler & Cutko 2010; Schafale 2012; Uhlig et al. 2016; among others).

Examples of applications

Applications of the EcoVeg approach are now well developed, especially in the U.S. (Franklin et al. 2015) and Canada, but increasingly across the Americas (Table 2). There is now a broad suite of inventory, monitoring, and ecological assessment programs that have integrated EcoVeg and associated classifications into their work flow from the lowest to the highest levels of the hierarchy.

Table 2. Examples of applications of the CNVC, USNVC and IVC. See also Franklin et al. (201	15).

	EcoVeg Level	Applications
	Level 1 – Formation Class	
	Level 2 – Formation Subclass	 U.S. Army Corps of Engineers – Stewardship (FGDC 1997) (USNVC) "Gap analysis" of protected area representation for Canada, USA, and Mexico (in part) using international land cover classes
Upper	Level 3 – Formation	 Ecological Integrity Assessment (Environmental Protection Agency – National Wetland Condition Assessment, NatureServe, State Natural Heritage Program) Fish and Wildlife Service (USNVC) Status and Trends of Wetlands in the Coastal Watersheds of the Conterminous United States (National Marine Fisheries Service) (USNVC) Natural Hazards and Cultural Transformations (NSF-Supported Research Grant). Human Relations Area Files, Yale University, New Haven CT (IVC)
	Level 4 – Division	1. Ecoregional Distribution – grasslands (NatureServe, World Wildlife Fund) (IVC)
	Level 5 – Macrogroup	1. Forest Assessment (US Forest Service Forest Inventory and Analysis Program) (USNVC)
		 Regional Assessments (U.S. Bureau of Land Management, NatureServe) (USNVC) Ecosystem Red List of Americas (NatureServe, IUCN) (IVC) Continental Mapping (NatureServe – North America, Latin America, Africa (with
		 Continental Mapping (NatureServe – North America, Latin America, America, Milla (With USGS)) (IVC) Biodiversity Indicators Dashboard, Aichi Biodiversity Targets, Convention on Biolo- gical Diversity (NatureServe) (IVC)
		6. Vegetation Zones of Canada (in part) (CNVC)
Mid	Level 6 – Group	 Natural Resource/Wildlife Habitat Inventory (U.S. National Park Service Vegetation Inventory Program, Northeast Association of Fish & Wildlife Agencies, Western Governors Association Initiative, State Natural Heritage Programs) (USNVC) Ecological Integrity Assessments (U.S. Fish and Wildlife Service, U.S. National Park
		Service, NatureServe, State Natural Heritage Programs) (USNVC) 3. Forest Assessment (U.S. Forest Service Forest Inventory and Analysis Program) (USNVC)
		 Vegetation composition, structure, and wildfire fuels modeling (LANDFIRE) (USNVC) National Mapping (U.S. Geological Survey – GAP Analysis Program, LANDFIRE) (USNVC)
		 Ecosystem Red List of terrestrial ecosystems in temperate and tropical North America (NatureServe) (IVC)
	Level 7 – Alliance	1. National Park mapping (U.S. National Park Service Vegetation Inventory Program) (USNVC)
		 Natural Resource/Wildlife Habitat Inventory (California Fish & Game / California Native Plant Society) (state level use of USNVC)
Lower	Level 8 – Association	 U.S. National Park Service Vegetation Inventory Program, State Natural Heritage Programs (Natural Resources Inventory) (USNVC)
		 Rare Plant Communities (The Nature Conservancy, NatureServe, State Natural Heritage Programs, Conservation Data Centres) (USNVC, CNVC)
		 National Forest Inventory (NFI) – incorporation of CNVC type information in NFI reporting.

Supporting infrastructure and peer review

USNVC

The USNVC is supported by an array of partnerships, acting through the Federal Geographic Data Committee Vegetation Subcommittee (http://fgdc.gov), which is

chaired by the U.S. Forest Service. Through the Subcommittee, the federal agencies and non-federal partners (NatureServe and the ESA's Vegetation Classification Panel) formalized standards for vegetation classification in 2008 (FGDC 2008; Peet 2008; Faber-Langendoen et al. 2009; Jennings et al. 2009), and continue to support plans that include priorities for development of classification content, databases, education and outreach. Information on the USNVC is available on the web at http://usnvc.org.

To support the USNVC, a public vegetation-plot database (VegBank; http://vegbank.org) was launched in 2004 (Peet et al. 2012). Although the primary purpose of archiving these records is to document the classification and facilitate its revision and improvement, this resource also allows scientists to address ecological questions from micro- to macro-scales. Examples of regional analyses based on plots now readily accessible in VegBank include xeric longleaf pine (*Pinus palustris*) association and alliance types from Virginia to Florida (Palmquist et al. 2015), Great Lakes alvar vegetation (Reschke et al. 1998), and species occurrence data across the Western Hemisphere (BIEN 2016)

The USNVC can be updated through a peer-review process administered by the Ecological Society of America's NVC Review Board (and authorized by the FGDC Vegetation Subcommittee), with changes published in annual editions of an on-line USNVC Proceedings (Franklin et al. 2012). This review process functions in two ways: (1) it establishes a minimum effort, including quality and spatial extent of data, required for proposing new vegetation types or significantly revising extant ones, and (2) it precludes an explosion of site-specific, potentially overlapping vegetation types, as all changes are reviewed in light of already established types (e.g., Matthews et al. 2011). The fundamental goal of the process is to allow for dynamic changes to the classification, while providing an authoritative version for users (US-NVC 2016).

CNVC

The CNVC has partnerships with all provinces and territories. The CNVC Technical Committee oversees the development of standards employed in data analysis and confirmation of vegetation types. Peer review meetings of regional experts are used to assess proposed types and to confirm or revise them. The classification, with supporting information, is available on the CNVC website (CNVC 2016b, http://cnvc-cnvc.ca). All plot data, supporting species taxonomy, and crosswalks to published provincial ecological classifications are compiled and maintained by Natural Resources Canada (NRCan). A standardized national database compiled from provincial/territorial plot data is maintained by NRCan, using the VPro data management tool (MacKenzie & Klassen 2009). However, individual data belong to the respective jurisdictions and are only available through specific data requests to the data owners.

IVC

NatureServe maintains the IVC, working in collaboration with international partners, such as International Union for Conservation of Nature (IUCN) and World Wildlife Fund (WWF), and with national partners especially the USNVC and CNVC, as well as the Bolivian NVC (Navarro 2011) and Ecuadorian NVC (Ministerio del Ambiente 2013), among others. A future goal is to establish a formal international review panel that would oversee collaboration around a few key international and continental classifications. NatureServe staff maintains the IVC content, and shares the data with 82 member programs (U.S. states, Canadian provinces and territories, and a number of Latin American countries). Information on the North American IVC is available on the web at http://natureserve.org/explorer.

Main features of the EcoVeg approach

Principles

The EcoVeg approach contains nine core principles, briefly summarized here (see Faber-Langendoen et al. 2014 for more details):

- 1. The classification is based on *existing vegetation* types, defined as the plant cover–including floristic composition and abundance and vegetation structure–documented at a specific location and time, under specified ecological conditions, and preferably described at an optimal time during the growing season.
- 2. Vegetation types are characterized by *full floristic* and *growth form (physiognomic)* composition, which together express *ecological* and *biogeographical* relations.
- 3. Vegetation characteristics can be described as a function of both *natural* and *cultural (or anthropogenic) processes.*
- 4. Characterizing and describing vegetation types is best accomplished using *plot data*, including both floristic and environmental site data, collected and compiled using *systematic protocols and survey techniques*.
- 5. Vegetation types can be defined using a *number of differentiating criteria*, including diagnostic, constant and dominant species, dominant and diagnostic growth forms, and compositional similarity (Fig. 3). The most useful criteria are those that express *environmental* and *biogeographical relationships* that clearly distinguish types. These criteria should be defined for application in the field or lab so that *recognizable field characteristics* are provided to ensure consistent identification using keys and other tools. Types are defined both extensively (e.g., a full list of types is developed within each level of the hierarchy, a list of plots is attributed to each type, range maps are provided, etc.) and intensively (e.g., concise differentiating criteria are

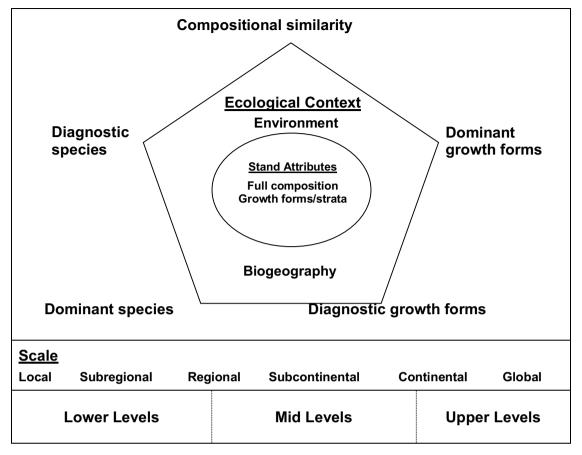


Fig. 3. Vegetation classification criteria for the USNVC. The diagram portrays the five vegetation criteria used to classify vegetation at all levels of the USNVC hierarchy (from FGDC 2008). These criteria are arranged from the most fine-scaled on the left to the most broad-scaled on the right. The five criteria are derived from stand attributes or plot data (inside oval) and reflect the ecological context (outside oval) of the stand or plot. The ecological context includes environmental factors and biogeography considered at multiple scales, as well as natural and human disturbance regimes.

provided for each type, including diagnostic and dominant species, growth forms, environmental site factors and biogeography) (Whittaker 1962, 1973).

- 6. Classification and field recognition of vegetation types creates a conceptual framework of vegetation pattern and process that provides a foundation for multiple applications (e.g., *vegetation mapping, monitoring, modeling*).
- 7. Differentiating criteria for vegetation types can be arranged *hierarchically*, from *upper levels* primarily based on general growth forms, to *middle levels* based on specific growth forms and floristics that include suites of general and regional combinations of characteristic species, to *lower levels* based primarily on regional to local floristics. At all levels, existing vegetation provides the primary criteria for definitions and descriptions within the hierarchy, but the hierarchical organization may be based on the ecological and biogeographical relations expressed by the vegetation.
- 8. An integrated hierarchy of vegetation types is best established by considering *each level as both independ*-

ent and inter-connected in a nested relationship; that is, criteria selected to differentiate levels in the hierarchy are sufficient to define and distinguish types of a particular level, thereby preventing it from being arbitrarily defined by the level immediately above or below in the hierarchy. Thus, the EcoVeg approach is both "top-down" and "bottom-up." This occasionally leads to some tension about how to nest types where the top- and bottom-driven methods intersect, but the dual approach provides for a more synthetic development of the system than would otherwise be the case.

9. The classification is maintained through a coordinating body that oversees the recognition and integration of new and revised vegetation types through a peerreview process. The goal is that at any one time there will be one standard set of recognized types that represents the current best understanding of the universe of ecosystems, based on vegetation variation.

Consistent classification sections

Two basic dichotomies guide the overall hierarchy; namely, the distinction between a) vegetated and nonvegetated, and b) natural and cultural. Within the natural we recognize a third, softer distinction between somewhat anthropogenic (we use the term "ruderal") and "near-natural" vegetation.

Vegetated and non-vegetated

All terrestrial areas are classified as vegetated that have \geq 1% surface coverage by live vascular and/or non-vascular plant species, including wetland and aquatic vegetation (rooted emergent, rooted submergent and floating aquatic vegetation).

Natural and cultural vegetation

Natural (including ruderal) vegetation is composed predominantly of spontaneously growing sets of plant species with composition shaped by both abiotic (site) and biotic processes; these are vegetation types whose species composition is primarily determined by non-human ecological processes (Küchler 1969; Westhoff & van der Maarel 1973; van der Maarel 2005). Although natural vegetation is variously impacted by human activities (e.g., logging, livestock grazing, fire, introduced pathogens and exotic species), it retains a distinctive set of spontaneous vegetation and ecological characteristics (Westhoff & van der Maarel 1973; Di Gregorio & Jansen 1996). It includes both near-natural (vegetation largely shaped by natural processes) and ruderal vegetation (vegetation shaped more strongly by anthropogenic processes, in combination with natural processes).

There is growing interest in weedy (including relatively ephemeral or episodic) and invasive vegetation types, along with those with no apparent historical natural analogs (the "novel" or "emerging" ecosystems of Hobbs et al. 2006; Morse et al. 2014). We refer to this vegetation as ruderal; that is "vegetation found on human-disturbed sites that may not have apparent recent historical natural analogs, and whose current composition and structure is not a function of continuous cultivation by humans and includes a broadly distinctive characteristic species combination, whether tree, shrub or herb dominated. The vegetation is often composed of invasive species, whether exotic or native, that have expanded in extent and abundance due to the human disturbances" (from Faber-Langendoen et al. 2014; see also Ellenberg 1988). For example, on abandoned farmlands in eastern North America, an old-field vegetation type is found that contains a mix of weedy native shrubs (e.g., Cornus foemina Mill.), exotic shrubs (e.g., Rhamnus cathartica L. and *Lonicera* spp.) and weedy forbs. It has no analog in the surrounding historic native forest vegetation of the region because of the underlying novel, human-driven disturbance represented by intensive agriculture.

Cultural vegetation possesses a distinctive structure and composition that is determined by the response to human intervention (cultural vegetation sensu stricto Küchler 1969; Di Gregorio & Jansen 1996). Characteristics of various types of cultural vegetation include: 1) regularly spaced herbaceous vegetation with substantial cover of bare soil for significant periods of the year (usually determined by tillage, chemical treatment, or agricultural flooding), 2) vegetation consisting of highly-manipulated growth forms or structures rarely found under natural plant development (usually determined by mechanical pruning, mowing, clipping, etc.), and 3) vegetation composed of species not native to the area that have been intentionally introduced to the site by humans and that would not persist without active management by humans (e.g., golf courses, plantations, arboreta).

Classification protocols for natural vegetation

General protocols

Vegetation plots

In general, for the EcoVeg approach, plot records can be obtained by conducting field surveys, collected through a variety of inventories, or by drawing them from available vegetation-plot databases (Dengler et al. 2011; http:// www.givd.info/). Given the comprehensive global and national scope of the classifications, the option of analyses at one or more hierarchy levels, and the wide variety of data sets available, the sampling (and re-sampling) designs will necessarily combine elements of different approaches (Peet & Roberts 2013). A fundamental concern is the need to ensure comprehensiveness of the sample (i.e., that the selected plot records encompass the range of vegetation and ecological variation within the scope of the classification).

Preparation of plot data

We encourage plot data sets where the spatial grain is largely constrained from 100 m² to 1000 m² (with allowances for extended sizes in highly-diverse tropical vegetation, e.g. Neldner & Butler 2008). Smaller plot sizes typically represent "within-community variation." Where multiple small plots are used within a stand (e.g., multiple 1 m² or 10 m² quadrats), we recommend aggregating them within a homogeneous area into a larger "exploded" plot, because the combined plot data are more accurate for determining diagnostic, constant and dominant species of a stand, even though species richness per unit area can only be approximated. We also encourage consistent plot sizes across structural types (e.g., forests and grasslands), using nested plot designs if needed, such as 100 m² modules within a 0.1 ha plot design (e.g., Shmida 1984; Peet et al. 1998).

Floristic, growth-form, and structural data should be gathered using a minimal set of strata in order to provide both compositional and vertical profiles of the vegetation. Recommended cover-abundance scales for both growth forms and species are provided in the FGDC standard (2008) and Jennings et al. (2009), with the minimum requirement of being able to nest within the Braun-Blanquet scale (Jennings et al. 2009). All vascular plants, including both overstory and understory species, should be included and used in analyses. To ensure long-term data comparison, plant names should follow a stated taxonomic standard. Flora of North America can, when completed, provide a standard across both the U.S. and Canada. Currently, in the U.S., USDA PLANTS (http:// plants.usda.gov/) is the most common nomenclatural standard. In Canada, standard species nomenclature for vascular plants (including English and French vernacular names) follows VASCAN (http://data.canadensys.net/ vascan/search); for bryophytes follows Flora of North America volumes 27, 28 & 29 (http://www.mobot.org/ plantscience/bfna/); and for lichens follows Esslinger (https://www.ndsu.edu/pubweb/~esslinge/chcklst/ chcklst7.htm). The CNVC website provides the standardized names for all species in its database. For the IVC, current nomenclatural standards include The Plant List (http://www.theplantlist.org/) and Tropicos (http:// www.tropicos.org/).

Grouping plot records

With respect to grouping plot records, it is not possible to provide quantitative guidance, given the diversity of practitioners and vegetation types across the Americas. Rather, we provide broad, contextual guidelines; namely, that consideration be given at the outset to growth form and structural (formation) criteria (e.g., forest type analyses should emphasize plots meeting the requirements for "Forest & Woodland" criteria). However, this is not intended to preclude analyses that include a wider range of structural variation in order to test the conceptual boundaries between classes, such as between grasslands and shrublands or bogs and acidic forest swamps.

Evaluation of vegetation types

When evaluating the grouping of plot records into types, the process may vary when working at formation levels versus lower levels (Tables 3 and 4). For mid and lower

Level	Growth Forms	Ecological Factors – Climate, Disturbance and Edaphic/Hydrology	Biogeography – Floristics/ Diagnostic species
Formation Class	Broad combinations of dominant general growth forms and specific growth forms. Overlapping general growth forms	basic moisture, temperature, and/or substrate or aquatic conditions	-
Formation Subclass	Combinations of general and specific dominant and diagnostic growth forms.	global macroclimatic factors driven primarily by latitude and continental position, or that reflect overriding sub- strate or aquatic conditions	-
Formation	Combinations of dominant and diagnostic growth forms	global macroclimatic conditions as modified by altitude, seasonality of precipitation, substrates, and hydrologic conditions	-
Division	Broadly uniform sets of growth forms and canopy closure	<i>Climate:</i> continental macroclimate separates formations by continental or major inter-continental climatic patterns. <i>Edaphic/Hydrology</i> : Broad range of conditions consistent with continental expression of formation	Large scale, continental bio- geography with largely non- overlapping floristics. One or more sets of strongly diagnostic (character) species; species have high fidelity but variable constancy

Table 3. Interpretive guidelines for vegetation and ecology criteria, for upper formation levels. The division level is included for comparison. Simplified from Faber-Langendoen et al. (2014). See also Table 4.

Table 4. Inte types (from f	Table 4. Interpretive guidelines for vegetation and ecology criteria, from division to association. These are "typical" criteria, and the role of factors may differ for some types (from Faber-Langendoen et al. 2014). See also Table 3 and Supplement S1.	and ecology criteria, from division e also Table 3 and Supplement S1	sion to association. Thes nt S1.	se are "typical" crite	ria, and the role of factor	s may differ for some
Level	Biogeography/Floristics	Diagnostic Species	Growth Forms	Climate	Disturbance regime/ Succession	Edaphic/Hydrology
Division	Large scale, continental, biogeo- graphy with largely non-overlap- ping floristics	One or more sets of strongly diagnostic species	Broadly uniform sets of growth forms and canopy closure	Continental macroclimate	Variable range of disturbance regimes consistent with formation	Broad range of conditions consistent with formation
Macro- group	Sub-continental to regional ecological gradient segment, reflected by sets of strongly diagnostic species; overall composition very distinct from other types	Multiple sets of strong dia- gostic species, including many strong differential and character species. Constant species become more im- portant; at least 25% constancy expected	Broadly uniform sets of growth forms and canopy closure – may be specific growth form variants that support floristic patterns	Sub-continental mesoclimate – indicative of primary regional gradients in vegetation	Broadly consistent, but variable disturbance regimes indicative of subcontinental climate	Broad range of conditions, some- times reflective of broad topo-edaphic interactions with climate
Group	Regional ecological gradient seg- ment (often broadly topo-edaphic) reflected by a set of moderately diagnostic species (at least a few species ranges fully contained); overall composition broadly distinct from other types	A set of moderately strong diagnostic species, preferably with one or more strong differentials or character species. Constancy of at least 25% expected for some species	Moderately uniform growth forms and canopy closure	Regional meso- climate – could indicate secondary regional gradients	Moderately consistent disturbance regime; may incorporate successional stages that are otherwise floristically similar	Moderate range of variation in specific topo-edaphic or hydrologic conditions
Alliance	Regional to sub-regional gradient segment (often more narrowly topo-edaphic or biogeographic), reflected by at least several moderate diagnostic species, including from the dominant strata; overall composition moderately distinct from other types	Several or more moderate diagnostic species, preferably including at least one strong differential (character species may be absent). Constant species more important for defining type, with at least 40% constancy expected	Moderately uniform growth forms and canopy closure, at least in the dominant layer	Regional to sub- regional topo- edaphic factors, sometimes reflective of biogeography and climate	Moderately specific disturbance regime – may group succession- ally related associations	Moderately specific edaphic or hydro- logic conditions
Association	Subregional to local ecological gradient segment reflected in several diagnostic species, including differential species and constant dominants across strata; overall composition not well separated from other types	At least a few diagnostic species, preferably including at least one moderate differential. Constancy 40–60% for a suite of species	Strongly uniform growth forms, in both dominant and other layers and degree of canopy closure	Climate rarely a driver; rather a narrow range of topo-edaphically related influences	Narrow range of disturbance regime – may have disturbance or successional relation- ships to other local associations	Narrow range of edaphic or hydro- logic conditions, indicative of locally significant factors

226

levels, a two-step process is often used (sometimes referred to as internal and external evaluation criteria). In the first step, the primary vegetation attributes of growth form, structure and floristics are used to evaluate the appropriateness of the vegetation types. In the second step, ecological (including biogeographic, environmental and dynamic) attributes are used to evaluate the type. The two-step process may be iterative, whereby the strength of both vegetation and ecological attributes are used to evaluate the type. For the upper levels, ecological criteria may play a more primary role (Fig. 4). Patterns of vegetation can also be related to major vegetation regions, such as comparing the plot distribution of the boreal forest macrogroup to the boreal ecoregion or zone. The comparison helps highlight the boreal-like conditions found outside the major boreal zone (Fig. 5).

Characterization of vegetation types

Characterization is a critical step in the classification process, as it provides the end-user with the important information about a type. For the CNVC, USNVC, and IVC, a standard template is used to describe each type (FGDC 2008; Jennings et al. 2009; http://cnvc-cnvc.ca/). These templates include a concept summary (abstract), physiognomy, floristics (including synoptic table, where available), environment, dynamics, geographic range, ecoregional distributions, classification comments, synonymy and relevant literature. The CNVC template contains more plot-based summary fields than the USNVC or IVC, reflecting the extensive plot data available for the forest types that are currently being described.

Additional information is added to complement the characterization of vegetation types for particular applications. Examples include assessments of degree of conservation significance (e.g. NatureServe's G (global), N (national), or S (state) ranks for conservation status (Master et al. 2012)), protection status, species' habitat suitability, recommendations for management, and photos or graphics.

Assignment rules

Assignment rules for near-natural vegetation

Assignment rules are largely guided by a number of constraining criteria, including growth forms and structure, floristics, environmental and biogeographical variables (Faber-Langendoen et al. 2014). Vegetation variables are primary, but the ecological context of the vegetation is emphasized throughout (cf., Mueller-Dombois & Ellenberg 1974). Briefly, the EcoVeg approach uses the following criteria (Fig. 3):

Growth forms and structure

Growth form criteria include: 1) diagnostic combinations of growth forms, 2) dominant growth forms, singly or in combination, and 3) vertical and horizontal structure of growth forms. Growth forms are defined as "the shape or appearance [physiognomy and structure] of a plant reflecting growing conditions and genetics" (FGDC 2008). Growth forms are based on structural types (e.g., tree), leaf form (e.g., broad-leaved macrophyll), relative plant and leaf size, and seasonal activity pattern (e.g., summergreen) (Whittaker 1975 p. 359; Box 1981; Box & Fujiwara 2005). Growth form descriptions are provided in Appendix B of Faber-Langendoen et al. (2014).

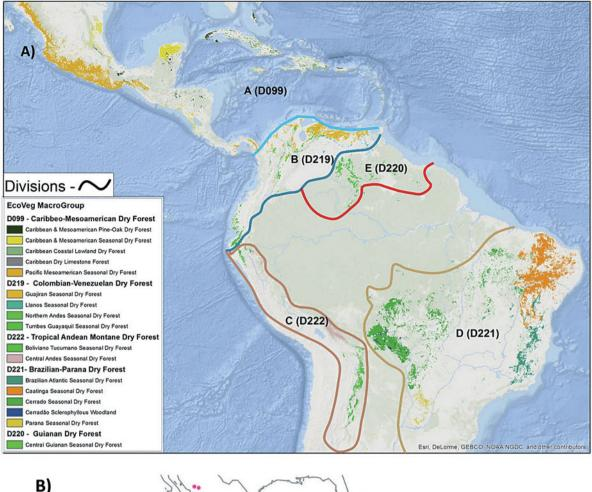
Floristics

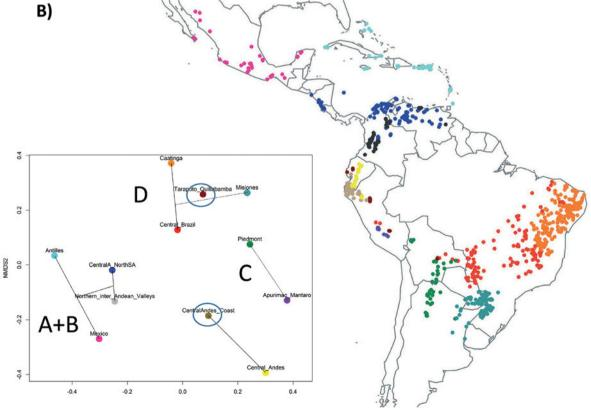
The definition of a vegetation type is summarized by "*characteristic species combinations*" (or "diagnostic combinations of species") including: a) diagnostic species (character and differential species), b) constant species, and c) dominant species (Westhoff & van der Maarel 1973; Chytrý & Tichý 2003). The characteristic species combination can be a strong indicator of bioclimatic, biogeographic, geo-edaphic, and successional conditions.

Compositional similarity

Compositional similarity is defined as a measure of the similarity in the presence and/or abundance of plant species between two or more plots or types. Numerical indices (e.g., Sorenson, Bray-Curtis, Euclidean distance) can

Fig. 4. Classification and distribution of forest divisions and macrogroups for the Tropical Dry Forest & Woodland Formation in the neotropics. The two figures show the congruence in concepts between IVC types based on literature review, expert judgement and mapping (4a) and an independent floristic site analysis (4b) by DRYFLOR (2016). (4a) Map of IVC divisions and macrogroups (from Comer et al. in prep). The number after each letter (A-E) is a database code for the IVC division (see Supplement S4). (4b) Floristic site analysis by DRYFLOR (2016) and comparison with IVC divisions. Analysis and distribution of neotropical dry forest sites is based on woody plants. Geographic distribution of "floristic groups" of 835 dry forest sites is on right, and ordination of floristic groups is on left (northern Inter-Andean valley type shown in black on right and grey on left). (The ordination shows higher level clusters, linked by grey lines, largely equivalent to IVC division concepts (compare distribution of division types A-D in 4a with 4b), and component forest groups, largely equivalent to IVC macrogroups. Andean montane macrogroups are dispersed among various DRYFLOR groups (see circled types in A, B and D), but are placed together in IVC Division C. Conversely, the Central Andes coast type is placed in IVC Division B with other coastal macrogroups, rather than with the Central Andes montane cluster of DRY-FLOR. Division E was not included in DRYFLOR analyses. Fig. 4b adapted and reprinted with permission from AAAS.





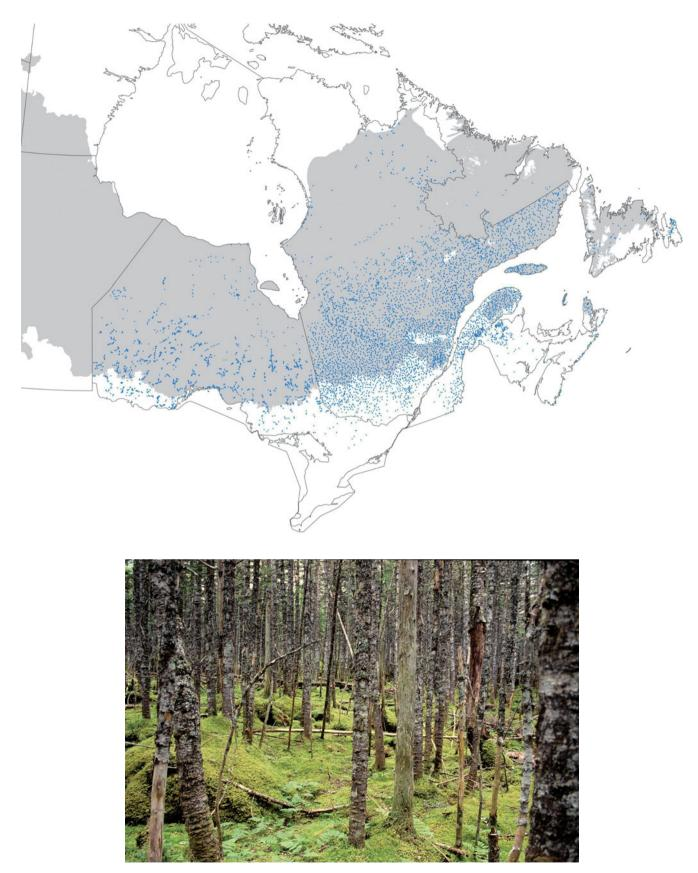


Fig. 5. Map of plots assigned to the "Eastern North American Boreal Forest Macrogroup" (M495). The grey shaded area represents the boreal zone according to "Vegetation Zones of Canada (CNVC 2016)." Photo by W.J. Meades (used with permission).

be used to assess the degree of compositional similarity (Mueller-Dombois & Ellenberg 1974; Peet & Roberts 2013). At middle scales of vegetation pattern (division, macrogroup, group), where plots increasingly lack overlap in species composition but occupy similar ecological and biogeographical space, compositional similarity is assessed using suites of diagnostic species and growth forms related to biogeographic patterns (Pignatti et al. 1994).

Ecological context

Criteria for ecological context include: 1) biogeography (from large biogeographic regions to regional biogeographic and biogeoclimatic zones), 2) climate (macro-, meso-, and microclimates), 3) disturbances/dynamics (natural and cultural disturbances, and successional patterns), and 4) topo-edaphic factors, including the topographic features of elevation, slope and aspect, as well as edaphic factors, such as pH, moisture, nutrients, and texture (Table 3, 4).

Constraining features by hierarchy levels

All of the criteria noted above come into play across most levels of the hierarchy (except for the top three levels, where growth forms and structure are largely definitive), but the utility and relevance of the criteria vary with the level in the hierarchy (Table 3, 4). The definition and presentation of each of the levels is summarized in Supplements S1 and S2, and full presentation of these levels is provided in Faber-Langendoen et al. (2014).

Assignment rules for ruderal vegetation

A ruderal type is recognized when invasive (non-native) or native weedy generalist species overwhelmingly dominate a stand (e.g., >90% relative cover), and substantially replace the typical native diagnostic species. Setting a high threshold minimizes the creation of new types until it is certain that a new characteristic combination of species has been formed. For example, within the Eastern North American Cool Temperate Forest Division, there are seven native forest macrogroups (e.g., Northern Pine & Oak - Hardwood Forest) and one ruderal forest macrogroup (Eastern North American Ruderal Forest). The latter macrogroup is typically found on abandoned farm fields that contain both weedy native and invasive exotic forest species (e.g., Acer platanoides Ruderal Forest, Robinia pseudo-acacia Ruderal Forest, and the old field Pinus strobus Ruderal Forest, with various generalist native trees (e.g., Acer rubrum), and invasive shrubs and herbs (e.g. Rhamnus cathartica, Alliaria petiolata). The wideranging weedy natives may be part of the diagnostic species of the division. The CNVC confines itself to natural/ semi-natural vegetation at this time (i.e., it does not consider ruderal (or cultural) vegetation).

Keys for type assignment

In the U.S., tools have been developed to automate the assignment of sample plots to already described vegetation types. The inter-agency LANDFIRE (Landscape Fire and Resource Management Planning Tools) Project, produces comprehensive maps of all U.S. vegetation, vegetation structure, and wildfire fuel conditions. Computerized algorithms, referred to as Auto-Keys, were developed and validated to key all samples to NatureServe Terrestrial Ecological Systems (Comer et al. 2003) and to USNVC groups and other map legend classes (Reid et al. 2015). Since 2005, this effort has made substantial advances in compiling and processing >500,000 vegetation plots nationwide, including standardizing many sample attributes (species taxonomy, structural classes, etc.). These data are maintained in one reference database and attributed in a consistent, repeatable fashion to the US-NVC.

The U.S. Forest Service Forest Inventory Assessment program systematically collects complete tree species data on forest plots across the country. A computerized key has been developed for eastern forests that assigns each plot to a USNVC macrogroup (Faber-Langendoen & Menard 2006; Menard et al. *in prep*) (Fig. 6).

The CNVC has developed an expert system to assign associations to National Forest Inventory (NFI) plots, so that NFI reporting on these plots can be attributed with the higher detail of the CNVC types. CNVC will develop field keys for associations and alliances in the near future.

Nomenclatural rules for natural vegetation

The EcoVeg approach for nomenclature is described in Jennings et al. (2009) and Faber-Langendoen et al. (2014). Briefly, for each type, we provide a scientific name, a translated scientific name (based on the vernacular plant names available from widely accepted standard taxonomic references), and a colloquial name. Translated names and colloquial names are provided in English and other languages (e.g., for CNVC both English and French, for much of Latin America both English and Spanish). The names can include ecological (e.g., boreal, tropical, cool, dry) and physiognomic terms (e.g., forest, grassland, bog, tundra) as well as plant species names, and may also include a biogeographic term (e.g., Californian, Vancouverian). Nomenclatural terms from other classifications can be noted in the section for synonymy. Nomenclatural rules are summarized in Faber-Langendoen et al. (2014).

For upper and mid-levels of the hierarchy, CNVC nomenclature matches the USNVC "colloquial name" (in English and French) when the types are equivalent, but the CNVC does not use "Scientific" and "Translated"



Fig. 6. Map of plots (USFS Forest Inventory and Analysis Program) assigned to the "Appalachian, Interior & Northeastern Mesic Forest Macrogroup" (M883). Plots were assigned using a computerized key based on the characteristic species combination of trees. Full floristic information is not typically available for these USFS plots (Menard et al. in prep). Photo by D. Faber-Langendoen. Map produced by James Garner.



names at these levels. At the alliance and association levels, CNVC nomenclature matches that of the USNVC, except for the addition of a French "Translated" name and the exclusion of the hierarchy level term (e.g., "alliance") and the physiognomy term (e.g., "Forest") (see Supplement S1).

Differences between CNVC and USNVC implementation of classification protocols

Within the above general guidelines, some differences in implementation are found between the CNVC and US-NVC (see Tables 3, 4 and Supplement S1). The upper four levels of the hierarchy (formation class, formation subclass, formation, and division) are identical between the two classifications, and the lowest level (association) is conceptually similar, although the formal definitions (Supplement S1) vary somewhat in emphasis. For levels 5, 6 and 7 (macrogroup, group and alliance), the CNVC distinguishes between types containing "zonal" vegetation (Pojar et al. 1987) versus types describing only "azonal" vegetation (Supplement S1). For "azonal" vegetation, the CNVC uses the same interpretive guidelines as the USNVC. For vegetation containing "zonal" conditions, at these hierarchy levels CNVC assignment criteria can be different from those of the USNVC:

- 1. At the macrogroup level, the emphasis in the CNVC is on plant species composition, abundance and/or dominance that reflects the primary regional climate in vegetation patterns on circum-mesic "zonal" sites, although these types also include physiognomically similar vegetation on relatively dry or moist sites within that climatic region. Macrogroup subtypes within these macrogroups are used to distinguish vegetation patterns that represent secondary gradients of regional climate or biogeographic distinctions within the type, as reflected by vegetation on circummesic "zonal" sites. In the USNVC, the emphasis is also on plant species composition, but no particular ecological gradient is given interpretive primacy at this level. That is, while both the USNVC and CNVC recognize broadly distinct "circum-mesic site" vs "dry site" vegetation, the USNVC does not impose an environmental order within the hierarchy, thereby recognizing edaphically and climatically driven vegetation patterns at either the macrogroup or group level (depending on the strength of the compositional response to the ecological gradient), a result which the CNVC seeks to avoid.
- 2. At the alliance and group levels, for vegetation within a macrogroup that contains "zonal" vegetation (above), the CNVC emphasizes the aggregation of associations that are ecologically related at the local to sub-regional scale (e.g., successionally related associations on edaphically similar sites). In such cases alli-

ances are first-order and groups second-order aggregates of associations and can only be drafted after associations have been developed. In the USNVC, top-down and bottom-up approaches may be used for any vegetation condition at any level (see also Faber-Langendoen et al. 2014, Appendix E with respect to development of alliance concepts).

To date, working mostly with forest vegetation containing "zonal" conditions, there is generally good correspondence between the CNVC and the USNVC at the macrogroup level. However, see Supplement S3 for some exceptions, especially the role of regional climate as a primary driver in differentiating macrogroups or macrogroup subtypes in the CNVC. For "azonal" vegetation, the two classifications are identical (Table 2) at the macrogroup level. However, the interpretive criteria for group and alliance types are generally quite different between the two classifications.

The EcoVeg approach allows for subtypes within each of the 8 levels. Although used sparingly by the USNVC and IVC, the CNVC uses subtypes extensively at the macrogroup (see above) and association levels. Association subtypes (subassociations) describe consistent patterns of species occurrence or dominance that do not indicate ecological differences strong enough to be recognized at the association level.

Differences in IVC implementation of classification protocols

IVC protocols are currently consistent with the USNVC protocols, but data sources are much more variable, with many plot-based studies completed at relatively small geographic scales. National, let alone, international plot databases do not exist for most countries in the tropics, and there is not yet a concerted international effort to systematically evaluate types across multiple biogeographic regions. However, the EcoVeg approach provides critical guidance on the criteria for types (Tables 3 and 4), thereby facilitating use of multiple secondary sources, including narrative descriptions, mapped information and plot-based analyses to comprehensively classify, describe and name vegetation types (e.g., the world grassland divisions in Dixon et al. 2013). The defined units can then be improved as rigorous analyses become available, such as the recently completed site-based floristic analyses of neotropical dry forests in Latin America (Fig. 4).

Classification protocols for cultural vegetation

Criteria for the description of cultural vegetation

Vegetation criteria are the primary properties used to define all types of cultural vegetation, but the role of ongoing human management processes is typically much stronger than ecological or biogeographic processes. Vegetation criteria include growth forms, floristics, and ecological setting (Di Gregorio & Jansen 1996). Excluded from the vegetation criteria are explicit habitat factors (e.g., climate, soil type) and land-use practices (e.g., grazed pasture versus ungrazed pasture), except as these are expressed in the vegetation.

Growth forms

As with natural vegetation, growth form criteria include: 1) diagnostic patterns of growth forms, 2) dominant growth forms, singly or in combination, and 3) vertical and horizontal structure of growth forms (Di Gregorio & Jansen 1996). Distinctive sets of cultural growth forms are not currently described, but will be needed (orchard tree, vineyard grape, row crop, etc.). Examples of specific criteria include: 1) regularly spaced vegetation with substantial cover of bare soil for significant periods of the year (e.g., tillage, chemical treatment, or agricultural flooding), and 2) dominant growth forms or structure that are highly manipulated and rarely found in natural vegetation (e.g., mechanical pruning, mowing, clipping, etc.).

Floristics

Floristic (crop or managed species) criteria include: 1) diagnostic combinations of species/crop or managed types, 2) dominant species, reflecting similar agricultural or developed vegetation patterns, and 3) vertical and horizontal structure of species. Together, these criteria are evaluated in a human management context. Examples of specific criteria include dominant vegetation comprising planted versus non-native species.

Ecological context

Criteria for ecological context include: 1) climate (macro-, meso-, and microclimate), although human management activities often overcompensate for many of the climatic effects, except at the extremes such as frost-free climates, extreme cold or drought climates, 2) effects of human activities (e.g., plowing, mowing), and 3) topo-edaphic factors, including creation of ponds, plowing, modifications of pH, moisture, nutrients, and texture. Because many crop species are planted and maintained outside their provenance, biogeography is rarely considered in the description of cultural types.

All type concepts based on these criteria should be derived from field observations, in which the crops or managed species, growth forms, and their abundances, along with the field observation record, overall vegetation structure, management activities and habitat setting are described. These field data provide the fundamental information for the description of types.

Type concepts

The development of a global cultural vegetation hierarchy is relatively novel and has no parallels in other global vegetation classifications. The approach developed here needs further testing and review. For the U.S., a comprehensive set of cultural vegetation types is available in pilot form for most levels, based on the Natural Resources Conservation Service's National Resources Inventory (NRI) (FGDC 2008, Appendix I). These may prove valuable as a global set of cultural types, pending further review.

Advantages and limitations of the approach

Advantages

The EcoVeg classification approach is gaining recognition as a comprehensive, hierarchical vegetation classification approach that can be used to catalog the vegetation of countries or other large areas. The classification principles and protocols are well articulated, and with the current level of development of the USNVC, those wishing to use the approach have a comprehensive example of its application (USNVC 2016). Extensive collaborations between and within countries have contributed to the integrity of the classification and its acceptance by users. Providing both colloquial (e.g., English, Spanish and/or French common names) and scientific names increases the user base. Use of both expert knowledge and plotbased analyses has ensured that the legacies of previous classification efforts were fully accessed and incorporated. Looking ahead, the open peer-review structure allows for ongoing improvement of the classification by vegetation ecologists, while retaining authoritative versions for users. The eight-level hierarchy of types allows users to select the levels most applicable to their needs.

Limitations

Developing and maintaining national and international classification frameworks requires considerable resources. Ongoing funding is an issue in the development and improvement of the classifications in both Canada and the U.S. In the present version of the USNVC, lack of systematic plot data for many types has hindered development of clear concepts, especially at lower levels. In Canada, the CNVC is still working towards a classification of all natural vegetation. The IVC needs development and testing of its type concepts at the upper and mid-levels, especially from experts in Asia, Middle East and Australia, for it to become truly international. In addition, alliances and associations are not available in most tropical countries. Other limitations include a somewhat complicated nomenclatural system for types, partly because multiple names are provided that are informative for both scientists and practitioners.

Author contributions

D.F.-L. initiated the first draft and coordinated all edits with coauthors. K.B. and D.M. led all CNVC content, including CNVC tables and figures. C.J. and D.F.-L. led the IVC content. R.K.P., T.K.-W. and E.M. assisted on USNVC content, and all authors read and edited multiple versions of the draft.

Acknowledgements

The development of the EcoVeg approach would not have been possible without support to the "Hierarchy Revisions Working Group" from the USNVC partners, including the Ecological Society of America Vegetation Classification Panel, NatureServe, and federal government agencies, especially the U.S. Forest Service (lead agency and chair), the U.S. Geological Survey, the U.S. National Park Service, and the U.S. Bureau of Land Management. For development of the IVC in Latin America, the knowledge and support of Gonzalo Navarro has been fundamental, as well as the contribution of Pat Comer, especially with mapping efforts that have served to test the classification beyond the U.S. For D.F.-L., the inspiration for the sometimes laborious work of classification and conservation comes from the convictions expressed in Gerard Manley Hopkins' poem, "The world is charged with the grandeur of God."

The CNVC Technical Committee has been actively developing the classification protocols and participating in correlation meetings for over a decade – their continued involvement has contributed immensely to the development of the CNVC. The development of the CNVC would not have been possible without the financial and staff support provided by Natural Resources Canada, or the willing provision of data and expertise by provinces and territories of Canada.

We thank Mary Russo for assistance with Table 1, Jon Hak for assistance with Figure 5, and Kevin Nimerfro with Figure 6. Thanks to Pat Comer for his review of the manuscript. We gratefully acknowledge contributions to the cost of making this publication available as Open Access from the Ecological Society of America, U.S. Forest Service, U.S. Geological Survey, NatureServe, and Natural Resources Canada – Canadian Forest Service, and NatureServe.

References

- Baldwin, K.A. & Meades, W.J. 2008. Canadian National Vegetation Classification. In: Talbot, S.S. (ed.), Proceedings of the Fourth International Conservation of Arctic Flora and Fauna (CAFF) Flora Group Workshop, pp. 66–69. 15–18 May 2007, Torshavn, Faroe Islands. CAFF Technical Report No. 15. Akureyri, IS.
- Barnosky, A.D., Hadly, E.A., Gonzalez, P., Head, J., Poly, P.D., Lawing, A.M., Eronen, J.T., Ackerly, D.D., Alex, K., (...) & Zhang, Zhibin. 2017. Merging paleobiology with conservation biology to guide the future of terrestrial ecosystems. *Science* 355 (6325): 594–693.
- B.C. Conservation Data Centre. 2016. BC Species and Ecosystems Explorer. B.C. Ministry of Environment. URL: http:// a100.gov.bc.ca/pub/eswp/ [accessed September 15, 2016]
- Beard, J.S. 1973. The physiognomic approach. In: Whittaker. R.H. (ed.) Ordination and classification of communities [Handbook of vegetation science 5], pp. 355–386. W. Junk, The Hague, NL.
- Becking, R.W. 1957. The Zurich-Montpellier School of phytosociology. *Botanical Review* 23: 411–488.
- BECWeb. 2016. Biogeoclimatic Ecosystem Classification Program. British Columbia Ministry of Forestry and Range, Research Branch, Victoria BC, CA. Available: www.for.gov. bc.ca/hre/becweb/index.html. [accessed September 19, 2016]
- BIEN (Botanical Information and Ecology Network). 2016. URL: http://bien.nceas.ucsb.edu/bien/ [accessed February 20, 2017]
- Borhidi, A. 1991. *Phytogeography and vegetation ecology of Cuba*. Akadémiai Kiadó, Budapest, HU.
- Box, E.O. 1981. Macroclimate and plant forms: An introduction to predictive modeling in phytogeography. W. Junk, The Hague, NL.
- Box, E.O. & Fujiwara, K. 2005. Vegetation types and their broad-scale distribution. In: van der Maarel, E. (ed.) Vegetation ecology, pp. 106–128. Blackwell Publishing. Malden, MA.
- Brown, D.E., Reichenbacher, F. & Franson, S.E. 1998. A Classification of North American Biotic Communities. The University of Utah Press, Salt Lake City, UT, US.
- CNVC (Canadian National Vegetation Classification). 2016a. Vegetation Zones of Canada [map]. Version 1.0 Scale: 1:5,000,000. Nat. Resour. Can., Can. For. Serv., Sault Ste. Marie, ON, CA.
- CNVC (Canadian National Vegetation Classification). 2016b. Canadian National Vegetation Classification [online]. Sault Ste. Marie, ON, CA URL: http://cnvc-cnvc.ca. System Requirements: Adobe Acrobat Reader v. 7.0 or higher. [accessed September 19, 2016]
- Chytrý, M. & Tichý, L. 2003. Diagnostic, constant and dominant species of vegetation classes and alliances of the Czech Republic: a statistical revision. *Folia Fac. Sci. Nat. Univ. Masarykianae Brun.* 108: 1–231.
- Comer, P., Faber-Langendoen, D., Evans, R., Gawler, S., Josse, C., Kittel, G., Menard, S., Pyne, M. Reid, (...) & Teague, J. 2003. Ecological Systems of the United States: A Working Classification of U.S. Terrestrial Systems. NatureServe, Arlington, VA. 61 pp. + Appendices.
- Cowardin, L.M., Carter, V., Golet, F.C. & LaRoe, E.T. 1979. Classification of the wetlands and deepwater habitats of the United States. U.S. Fish and Wildlife Service, Washington, D.C., US.

- Delcourt, P.A. & Delcourt, H.R. 1987. Long-term forest dynamics of the temperate zone: A case study of late-quaternary forests in Eastern North America. *Ecological Studies* 63. Springer Verlag, New York, US. 439 pp.
- Dengler, J., Chytrý, M. & Ewald, J. 2008. Phytosociology. In: Jørgensen, S.E. & Fath, B.D. (eds) *Encyclopedia of Ecology*, pp. 2767–2779. Elsevier Science.
- Dengler, J., Jansen, F., Glöckler, F., Peet, R.K., De Cáceres, M., Chytrý, M., Ewald, J., Oldeland, J., López-González, G., (...) & Spencer, N. 2011. The Global Index of Vegetation-Plot Databases (GIVD): a new resource for vegetation science. *Journal of Vegetation Science* 22: 582–597.
- Di Gregorio, A. & Jansen, L.J.M. 1996. FAO Land Cover Classification: A dichotomous, Modular-Hierarchical Approach. Rome, Italy: Food and Agriculture Organization of the United Nations. 11 p.
- Dixon, A., Faber-Langendoen, D., Josse, C., Morrison, J. & Loucks, C.J. 2014. Distribution mapping of world grassland types. *Journal of Biogeography* 41: 2003–2019.
- DRYFLOR. 2016. Plant diversity patterns in neotropical dry forests and their conservation implications. *Science* 353: 1383–1387.
- Ellenberg, H. 1988. Vegetation ecology of Central Europe. 4th ed. English Translation. Translated by Gordon K. Strutt. Cambridge University Press, GB.
- Environment Yukon. 2016. A field guide to ecosite identification for the Boreal Low Subzone of Yukon. Department of Environment, Policy, Planning & Aboriginal Relations Branch, ELC Program, Government of Yukon, Whitehorse, Yukon, CA. 281 p.
- Faber-Langendoen, D. & Menard, S. 2006. A Key to Eastern Forests of the United States: Macrogroups, Groups, and Alliances. NatureServe, Arlington, VA, US.
- Faber-Langendoen, D., Tart, D.L. & Crawford, R.H. 2009. Contours of the revised U.S. National Vegetation Classification standard. *Bulletin of the Ecological Society of America* 90: 87–93.
- Faber-Langendoen, D., Keeler-Wolf, T., Meidinger, D., Tart, D., Hoagland, B., Josse, C., Navarro, G., Ponomarenko, S., Saucier, J.-P., Weakley, A. & Comer, P. 2014. EcoVeg: A new approach to vegetation description and classification. *Eco-logical Monographs* 84: 533–561.
- Faber-Langendoen, D., Keeler-Wolf, T., Meidinger, D., Josse, C., Weakley, A., Tart, D., Navarro, G., Hoagland, B., Ponomarenko, S., Fults, G. & Helmer, E. 2016. *Classification and Description of World Formation Types*. Gen. Tech. Rep. RMRS-GTR-346. Fort Collins, CO: US. Department of Agriculture, Forest Service, Rocky Mountain Research Station. 222 p.
- FGDC (Federal Geographic Data Committee). 2008. FGDC-STD-005-2008. National Vegetation Classification Standard, Version 2. Vegetation Subcommittee, U.S. Geological Survey, Reston, VA. 55 pp. + Appendices.
- FGDC (Federal Geographic Data Committee). 2012. FGDC-STD-018-2012. Coastal and Marine Ecological Classification Standard, Version 4.0. Marine and Coastal Spatial Data Subcommittee. U.S. Geological Survey, Reston, VA, US. 258 pp. + Appendices.
- Franklin, S., Faber-Langendoen, D., Jennings, M., Keeler-Wolf, T., Loucks, O., McKerrow, A., Peet, R.K. & Roberts, D. 2012. Building the United States National Vegetation Classification. *Annali di Botanica* 2: 1–9.
- Franklin, S.B., Comer, P., Evens, J., Ezcurra, E., Faber-Langendoen, D., Franklin, J., Jennings, M., Josse, C., Lea, C. (...) & McKerrow, A. 2015. How a national vegetation classifica-

- Gawler, S. & Cutko, A. 2010. *Natural landscapes of Maine: a guide to natural communities and ecosystems*. Maine Natural Areas Program, Maine Department of Conservation, Augusta, Maine, US. 347 p.
- Grossman, D.H., Faber-Langendoen, D., Weakley, A., Anderson, M., Bourgeron, P.S., Crawford, R., Goodin, K., Landaal, S., Metzler, K., (...) & Sneddon, L. 1998. International Classification of Ecological Communities: Terrestrial Vegetation of the United States. Volume I. The National Vegetation Classification System: Development, Status, and Applications. The Nature Conservancy, Arlington, VA, US.
- Henson, B.L. & Bakowsky, W.D. 2014. *Plant community ranking methodology: alvars, dunes, prairies.* Natural Heritage Information Centre, Ontario Ministry of Natural Resources and Forestry, Peterborough, ON, CA.
- Hoagland, B. 2000. The vegetation of Oklahoma: a classification for landscape mapping and conservation planning. *The Southwestern Naturalist* 45: 385–420.
- Hobbs, R.J., Arico, S., Aronson, J., Baron, J.S., Bridgewater, P., Cramer, V.A., Epstein, P.R., Ewel, J.J., Klink, C.A. (...) & Zobel, M. 2006. Novel ecosystems: theoretical and management aspects of the new ecological world order. *Global Ecology and Biogeography* 15: 1–7.
- IUCN. 2016. A Global Standard for the Identification of Key Biodiversity Areas, Version 1.0. 1st ed. Gland, CH: IUCN.
- Jennings, M.D., Faber-Langendoen, D., Loucks, O.L., Peet, R.K. & Roberts, D. 2009. Standards for Associations and Alliances of the U.S. National Vegetation Classification. *Ecological Monographs* 79: 173–199.
- Josse, C., Navarro, G., Comer, P., Evans, R., Faber-Langendoen, D., Fellows, M., Kittel, G., Menard, S., Pyne, M., (...) & Teague, J. 2003. Ecological Systems of Latin America and the Caribbean: A Working Classification of Terrestrial Systems. NatureServe, Arlington, VA, US.
- Keith, D.A., Rodríguez, J.P., Rodríguez-Clark, K.M., Nicholson, E., Aapala, K., Alonso, A., Asmussen, M., Bachman, S., Bassett, A., (...) & Zambrano-Martínez, S. 2013. Scientific Foundations for an IUCN Red List of Ecosystems. *Public Library Of Science (PLOS)* 8 (5) e62111: 1–25 + Supplements.
- Küchler, A.W. 1969. Natural and cultural vegetation. *The Professional Geographer* 21:383–385.
- MacKenzie, W.H. & Klassen, R. 2009. VPro 13: Software for management of ecosystem data and classification. Version 6.0. British Columbia Ministry of Forestry and Range, Research Branch, Victoria BC, CA. URL: https://www.for.gov. bc.ca/hre/becweb/resources/software/vpro/index.html. [accessed October 12, 2017]
- Marriott, H., Faber-Langendoen, D. & Ode, D.J. Finding the best remaining Black Hills montane grasslands, the first step in conservation. *Prairie Naturalist* 2016: 102–105.
- Master, L.L., Faber-Langendoen, D., Bittman, R., Hammerson, G.A., Heidel, B., Ramsay, L., Snow, K., Teucher, A. & Tomaino, A. 2012. NatureServe Conservation Status Assessments: Factors for Evaluating Species and Ecosystem Risk. NatureServe, Arlington, Virginia, US.
- Matthews, E.M., Peet, R.K. & Weakley, A.S. 2011. Classification and description of alluvial plant communities of the Piedmont region, North Carolina, US. *Applied Vegetation Science* 14: 485–505.
- McLaughlan, M.S., Wright, R.A. & Jiricka, R.D. 2010. *Field guide to the ecosites of Saskatchewan's provincial forests*. Saskatchewan Ministry of Environment, Forest Service, Prince Albert, SK, CA.

- Ministerio del Ambiente del Ecuador. 2013. *Sistema de Clasificación de los Ecosistemas del Ecuador Continental*. Subsecretaría de Patrimonio Natural. Quito, Ecuador. 232 p.
- Morse, N.B., Pellissier, P.A., Cianciola, E.N., Brereton, R.L., Sullivan, M.M., Shonka, N.K., Wheeler, T.B. & McDowell, W.H. 2014. Novel ecosystems in the Anthropocene: a revision of the novel ecosystem concept for pragmatic applications. *Ecology and Society* 19: 12.
- MRNQ (Ministère des Ressources naturelles du Québec), Forêt Québec. 2002+. Les guides de reconnaissance des types écologiques. Gouvernement du Québec, Québec, QC. URL: http://www.mffp.gouv.qc.ca/forets/inventaire/guidetypes-ecologiques-carte.jsp [accessed May 2015].
- Mueller-Dombois, D. & Ellenberg, H. 1974. *Aims and methods of vegetation ecology*. John Wiley and Sons, New York, US. 547 p.
- Navarro, G. 2011. *Clasificación de la Vegetación de Bolivia.* Centro de Ecología Difusión Simón I. Patiño. Santa Cruz, BO. 713 p.
- Neldner, V.J. & Butler D.W. 2008. Is 500 m² an effective plot size to sample floristic diversity for Queensland's vegetation? *Cunninghamia* 10: 513–519.
- OMNR (Ontario Ministry of Natural Resources). 2009. Ecological Land Classification Field Manual – Operational Draft, April 20th, 2009 – Great Lakes-St. Lawrence. Ecological Land Classification Working Group, Ontario Ministry of Natural Resources, Science and Research Branch, Natural Resources and Inventory Section, Sault Ste Marie, ON, CA.
- Palmquist, K.A., Peet, R.K. & Carr, S.C. 2015. Xeric Longleaf Pine Vegetation of the Atlantic and East Gulf Coast Coastal Plain: an Evaluation and Revision of Associations within the U.S. National Vegetation Classification. Proceedings of the U.S. National Vegetation Classification 1:1.
- Peet, R.K. 2008. A decade of effort by the ESA Vegetation Panel leads to a new federal standard. *Bulletin of the Ecological Society of America* 89: 210–211.
- Peet, R.K., Lee, M.T., Jennings, M.D. & Faber-Langendoen, D. 2012. VegBank: a permanent, open-access archive for vegetation plot data. *Biodiversity & Ecology* 4: 233–241.
- Peet, R.K. & Roberts, D.W. 2013. Classification of natural and semi-natural vegetation. Chapter 4. In: van der Maarel, E. & Franklin, J. (eds.) Vegetation Ecology. 2nd ed. Oxford University Press, New York, New York, US.
- Peet, R.K., Wentworth, T.R. & White, P.S. 1998. The North Carolina Vegetation Survey protocol: a flexible, multipurpose method for recording vegetation composition and structure. *Castanea* 63: 262–274.
- Pignatti, S., Oberdorfer, E., Schaminée, J.H.J. & Westhoff, V. 1994. On the concept of vegetation class in phytosociology. *Journal of Vegetation Science* 6: 143–152.
- Pojar, J., Klinka, K. & Meidinger, D.V. 1987. Biogeoclimatic ecosystem classification in British Columbia. *Forest Ecology* and Management 22: 119–154.
- Reid, M., Comer, P., Lundberg, B., Smith, J., Drake, J., Faber-Langendoen, D., Harkness, M., Kittel, G., Menard, S., (...)
 & Teague, J. 2015. *Developing Auto-Keys for LANDFIRE*

Vegetation Mapping: 2014–2015 CONUS Project Report. Report prepared for Inter-Agency LANDFIRE Program by NatureServe, Arlington VA, US. 69 p + Appendices and Data Tables.

- Reschke, C., Reid, R., Jones, J., Feeney, T. & Potter, H. 1998. Conserving Great Lakes Alvars. Final Technical Report of the International Alvar Conservation Initiative. The Nature Conservancy, Great Lakes Program, Chicago, IL, US. 119 pp. plus 4 appendices.
- Sawyer, J.O., Keeler-Wolf, T. & Evens, J.M. 2009. A manual of California vegetation. 2nd ed. California Native Plant Society. Sacramento, CA, US.
- Sayre, R., Comer, P., Hak, J., Josse, C., Bow, J., Warner, H., Larwanou, M., Kelbessa, E., Bekele, T., (...) & Waruingi, L. 2013. A New Map of Standardized Terrestrial Ecosystems of Africa. Washington, DC, US: Association of American Geographers.
- Schafale, M.P. 2012. Guide to the Natural Communities of North Carolina, Fourth Approximation. North Carolina Natural Heritage Program, Department of Environment and Natural Resources. Raleigh, NC, US. 208 p.
- Shimwell, D.W. 1971. The description and classification of vegetation. University of Washington Press, Seattle, WA, US.
- Shmida, A. 1984. Whittaker's plant diversity sampling method. *Israel Journal of Botany* 33: 41–46.
- Uhlig, P.W.C., Chapman, K., Baldwin, K., Wester, M. & Yanni, S. 2016. Draft boreal treed vegetation type factsheets. Ecological Land Classification Program, Ontario Ministry of Natural Resources & Forestry, Science & Information Branch, Sault Ste. Marie, ON, CA.
- UNESCO (United Nations Educational, Scientific, and Cultural Organization). 1973. *International Classification and Mapping of Vegetation*. Series 6. Ecology and Conservation. United Nations, Paris, FR.
- USNVC [United States National Vegetation Classification]. 2016. United States National Vegetation Classification Database, V2.0. Federal Geographic Data Committee, Vegetation Subcommittee, Washington DC. URL: http://usnvc.org [accessed February 20, 2017.]
- van der Maarel, E. 2005. Vegetation ecology: an overview. In: van der Maarel, E. (ed.) *Vegetation ecology*, pp. 1–51. Blackwell Publishing, MA, US.
- Westhoff, V. & van der Maarel, E. 1973. The Braun-Blanquet approach. In: Whittaker. R.H. (ed.) Ordination and classification of communities [Handbook of vegetation science 5], pp. 617–726. W. Junk, The Hague, NL.
- Whittaker, R.H. 1962. Classification of natural communities. Botanical Review 28: 1–239.
- Whittaker, R.H. 1973. Approaches to classifying vegetation. In:
 Whittaker. R.H. (ed.) Ordination and classification of communities. Handbook of Vegetation Science 5, pp. 322–354.
 W. Junk, The Hague, NL.
- Whittaker, R.H. 1975. Communities and ecosystems. 2nd ed. MacMillan, New York, US.

Author addresses

Faber-Langendoen, Don (Corresponding author, don_faber-langendoen@natureserve.org)¹, Baldwin, Ken (ken.baldwin@ canada.ca)², Peet, Robert (peet@unc.edu)³, Meidinger, Del (delmeidinger@gmail.com)⁴, Muldavin, Esteban (muldavin@unm. edu)⁵, Keeler-Wolf, Todd (Todd.Keeler-Wolf@wildlife.ca.gov)⁶, Josse, Carmen (carmenjosse@ecociencia.org)⁷

¹NatureServe, Conservation Science Division, 4600 N. Fairfax Dr., 7th Floor, Arlington, VA 22203, United States

² Natural Resources Canada, Great Lakes Forestry Centre, 1219 Queen Street East, Sault Ste. Marie, ON, P6A 2E5, Canada

³ Department of Biology, University of North Carolina at Chapel Hill, Campus Box 3280, UNC-CH, Chapel Hill, NC 27599-3280, United States

⁴ Meidinger Ecological Consultants Ltd., 639 Vanalman Ave., Victoria, BC, V8Z 3A8, Canada

⁵ Natural Heritage New Mexico, Biology Department, University of New Mexico, Albuquerque, NM 37131, United States

⁶Biogeographic Data Branch, California Department of Fish and Wildlife, 1416 9th St., Sacramento, CA 95814, United States ⁷EcoCiencia, Quito, Ecuador

Electronic Supplements

Supplementary material associated with this article is embedded in the pdf of this article. The online version of Phytocoenologia is hosted at the journal's website http://www.schweizerbart.com/journals/phyto. The publisher does not bear any liability for the lack of usability or correctness of supplementary material.

Supplement S1: Definitions (with an example) of the hierarchy levels for natural vegetation for the IVC, CNVC and USNVC. Supplement S2: Definitions (with an example) of the hierarchy levels for cultural vegetation. Supplement S3: Examples of USNVC vs CNVC treatments of natural vegetation found in both the U.S. and Canada. Supplement S4: List of Vegetation Types, from Formation to Macrogroup, for the Americas.

Please save the electronic supplement contained in this pdf-file by clicking the blue frame above. After saving rename the file extension to .zip (for security reasons Adobe does not allow to embed .exe, .zip, .rar etc. files).

Supporting Information to the paper Faber-Langendoen, D., K. Baldwin, T.Keeler-Wolf, D. Meidinger[,] E. Muldavin, R. K. Peet & C. Josse. 2018. The EcoVeg approach in the Americas: U.S., Canadian and International Vegetation Classifications.

SUPPLEMENT S1. Definitions (with an example) of the hierarchy levels for natural vegetation for the IVC, CNVC and USNVC. All classifications share the same definitions for L1 - L4. For L5 - L8 some differences, shown in separate sub-rows, occur for the CNVC. Nomenclature shares common principles but the CNVC only uses the Colloquial name for Levels 1 through 6 and, for L8 (association), does not use a physiognomic term.

Natu	ural Hierarchy	Definition	Example
	L1 – Formation Class	A vegetation type defined by broad combinations of dominant general growth forms adapted to basic moisture, temperature, and/or substrate or aquatic conditions.	Scientific Name: Mesomorphic Shrub & Herb Vegetation Colloquial Name: Shrub & Vegetation
Upper	L2 – Formation Subclass	A vegetation type defined by a combination of general dominant and diagnostic growth forms that reflect global mega- or macroclimatic factors driven primarily by latitude and continental position, or that reflect overriding substrate or aquatic conditions.	Scientific Name: Temperate & Boreal Shrub & Herb Vegetation Colloquial Name: Temperate & Boreal Grassland & Shrubland
	L3 – Formation	A vegetation type defined by combinations of dominant and diagnostic growth forms that reflect global macroclimatic conditions as modified by altitude, seasonality of precipitation, substrates, and hydrologic conditions.	Scientific Name: Temperate Shrub & Herb Vegetation Colloquial Name: Temperate Grassland & Shrubland
Mid	L4 – Division	A vegetation type defined by combinations of dominant and diagnostic growth forms and a broad set of diagnostic plant species that reflect biogeographic differences in composition and continental differences in mesoclimate, geology, substrates, hydrology, and disturbance regimes.	Scientific Name: Andropogon – Stipa – Bouteloua Grassland & Shrubland Colloquial Name: Central North American Grassland & Shrubland

USNVC/IVC: A vegetation type defined by moderate sets of diagnostic plant species and diagnostic growth forms that reflect biogeographic difference in composition and sub-continental to regional mesoclimate, geology, substrates, hydrology, and disturbance regimes.	Scientific Name: Andropogon gerardii – Schizachyrium scoparium – Sorghastrum nutans Grassland & Shrubland Colloquial Name: Central Lowlands Tallgrass Prairie
CNVC: For Upland Vegetation That Includes "Zonal" Vegetation (Pojar et al 1987): A regionally distinct subset of plant species composition, abundance and/or dominance, representing primary regional climatic gradients as reflected in vegetation patterns on circum-mesic ("zonal") sites. For "Azonal" Vegetation: same as USNVC/IVC.	Colloquial Name: Central Lowlands Tallgrass Prairie
USNVC/IVC: A vegetation type defined by a relatively narrow set of diagnostic plant species (including dominants and co-dominants), broadly similar composition, and diagnostic growth forms that reflect regional mesoclimate, geology, substrates, hydrology, and disturbance regimes.	Scientific Name: <i>Andropogon gerardii</i> – <i>Heterostipa spartea –Muhlenbergia</i> <i>richardsonis</i> Grassland Colloquial Name: Northern Tallgrass Prairie
CNVC: For Upland Vegetation That Includes "Zonal" Vegetation (Pojar et al 1987): An aggregation of alliances within the regional vegetation defined by a macrogroup (or subtype), with consistency in dominant and/or diagnostic species. Groups describe regionally generalized vegetation patterns attributable to ecological drivers such as edaphic or geological conditions within the macrogroup (subtype), successional relationships within the macrogroup (subtype), etc. For "Azonal" Vegetation: same as USNVC/IVC.	Not yet developed for CNVC
USNVC/IVC: A vegetation type defined by a characteristic range of species composition, habitat conditions, physiognomy, and diagnostic species, typically at least one of which is found in the uppermost or dominant stratum of the vegetation. Alliances reflect regional to subregional climate, substrates, hydrology, moisture/nutrient factors, and disturbance regimes.	Scientific Name: Andropogon gerardii – Sporobolus heterolepis – Muhlenbergia richardsonis Northern Grassland Colloquial Name: Northern Mesic Tallgrass Prairie
	 diagnostic plant species and diagnostic growth forms that reflect biogeographic difference in composition and sub-continental to regional mesoclimate, geology, substrates, hydrology, and disturbance regimes. CNVC: For Upland Vegetation That Includes "Zonal" Vegetation (Pojar et al 1987): A regionally distinct subset of plant species composition, abundance and/or dominance, representing primary regional climatic gradients as reflected in vegetation patterns on circum-mesic ("zonal") sites. For "Azonal" Vegetation: same as USNVC/IVC. USNVC/IVC: A vegetation type defined by a relatively narrow set of diagnostic plant species (including dominants and co-dominants), broadly similar composition, and diagnostic growth forms that reflect regional mesoclimate, geology, substrates, hydrology, and disturbance regimes. CNVC: For Upland Vegetation That Includes "Zonal" Vegetation (Pojar et al 1987): An aggregation of alliances within the regional vegetation defined by a macrogroup (or subtype), with consistency in dominant and/or diagnostic species. Groups describe regionally generalized vegetation patterns attributable to ecological drivers such as edaphic or geological conditions within the macrogroup (subtype), successional relationships within the macrogroup (subtype), etc. For "Azonal" Vegetation: same as USNVC/IVC. USNVC/IVC: A vegetation type defined by a characteristic range of species composition, habitat conditions, physiognomy, and diagnostic species, typically at least one of which is found in the uppermost or dominant stratum of the vegetation. Alliances reflect regional to subregional climate, substrates, hydrology,

	 CNVC: For Upland Vegetation That Includes "Zonal" Vegetation (Pojar et al 1987): An aggregation of associations, with consistency in dominant and/or diagnostic species, describing regionally repeating vegetation patterns at the local to sub-regional scale. Alliances are created by grouping associations that are ecologically "related" into more generalized ecological types (e.g., successionally related associations on similar edaphic conditions can be aggregated into more generalized alliances). For "Azonal" Vegetation: same as same as USNVC/IVC. 	Not yet developed for CNVC
L8 – Association	USNVC/IVC: A vegetation type defined by a characteristic range of species composition, diagnostic species occurrence, habitat conditions and physiognomy. Associations reflect subregional to local topo-edaphic factors of substrates, hydrology, disturbance regimes and climate.	Scientific Name: Andropogon gerardii – Heterostipa spartea - Sporobolus heterolepis Grassland Colloquial Name: Northern Mesic Big Bluestem Prairie
	CNVC: A plant community type with consistency of species dominance and overall floristic composition, having a clearly interpretable ecological context in terms of site-scale climate, substrate and/or hydrology conditions, moisture/nutrient factors and disturbance regimes, as expressed by diagnostic indicator species.	Scientific Name: Andropogon gerardii – Heterostipa spartea - Sporobolus heterolepis Colloquial Name: Northern Mesic Big Bluestem Prairie

SUPPLEMENT S2. Definitions (with an example) of the hierarchy levels for cultural vegetation.

These definitions are used by the USNVC and IVC (see FGDC 2008, Faber-Langendoen et al. 2014). The name of the level can be added to a type name for clarity, where needed (e.g. Agricultural & Developed Vegetation Cultural Class).

Cultural Hierarchy		Definition (Faber-Langendoen et al. 2014)	Example	
	L1 – Cultural Class	A cultural vegetation type defined by a broad and characteristic combination of dominant growth forms adapted to relatively intensive human manipulations, as reflected in relatively rapid changes in structure and/or composition.	Scientific Name: Anthromorphic Vegetation Colloquial Name: Agricultural & Developed Vegetation	
Upper	L2 – Cultural Subclass	A cultural vegetation type defined by broad combinations and degree of herbaceous versus woody growth forms that reflects global human management activities.	Scientific/Colloquial Name: Woody Agricultural Vegetation	
UD	L3 – Cultural Formation	A cultural vegetation type defined by the degree to which canopy structure of dominant growth forms is annually converted or heavily manipulated / harvested.	Scientific/Colloquial Name: Forest Plantation & Agroforestry	
	L4 – Cultural Subformation	A cultural vegetation type defined by the spatial structure of the vegetation, including whether in swards, rows, and degree of manipulation to the canopy.	Scientific/Colloquial Name: Forest Plantation	
T	L5 – Cultural Group	A cultural vegetation type defined by a common set of growth forms and many diagnostic plant taxa sharing a broadly similar region and climate, and disturbance factors.	Scientific /Colloquial Name: Temperate & Boreal Plantation	
Mid	L6 – Cultural Subgroup	A cultural vegetation type defined by a common set of growth forms and diagnostic species (taxa) preferentially sharing a similar set of regional edaphic, topographic, and disturbance factors.	Scientific/ Colloquial Name: Eastern North American Forest Plantation	

	L7 – Cultural Type	A cultural vegeation type defined by one or more dominant or co- dominant species, as well as habitat conditions, and physiognomy.	Scientific Name : <i>Pinus strobus – Pinus resinosa</i> <i>– Pinus banksiana</i> Native Plantation
ower			Colloquial Name : Native Northern Pine Plantation
Γ	L8 – Cultural Subtype	A cultural vegetation type defined by one or more dominant or co- dominant species, in conjunction with a characteristic set of associated species, habitat conditions and physiognomy.	Scientific Name: Pinus strobus Plantation Colloquial Name: White Pine Plantation

SUPPLEMENT S3. Examples of USNVC vs CNVC treatments of natural vegetation found in both the U.S. and Canada.

1) Great Plains Rough Fescue Prairie:

USNVC	CNVC	Comments
M051 Great Plains Mixedgrass & Fescue Prairie	CM332 Great Plains Rough Fescue Prairie	Identical vegetation condition (range almost
Macrogroup	Macrogroup	entirely in Canada):
		 CNVC recognizes at macrogroup level
G332 Northern Great Plains Rough Fescue		because primary environmental driver is
Prairie Group		regional climate;
		 USNVC recognizes at group level because
		there are few diagnostic species that
		distinguish the type from other groups, and
		the climate is transitional from boreal to
		plains.

2) Boreal Forests:

USNVC	CNVC	Comments
M495 Eastern North American Boreal Forest	M495 Eastern North American Boreal Forest	Shared macrogroup (range almost entirely in
Macrogroup	Macrogroup	Canada)
	CM495a Atlantic Subtype: 4 groups e.g., CG0003 Atlantic Boreal Mesic Balsam Fir - Paper Birch - White Spruce Forest;	 CNVC recognizes 2 macrogroup subtypes. Within each subtype, group, alliance, and association types describe regional to local topo-edaphic, microclimate & seral
	CM495b Ontario-Quebec Subtype: 4 groups e.g., CG0006 Ontario-Quebec Boreal Mesic-Moist Black Spruce (Jack Pine) Forest.	 variation; USNVC follows CNVC, but scaling of CNVC types in terms of USNVC interpretive conventions is under review.

3) Rocky Mountain Subalpine and High Montane Forests:

USNVC	CNVC	Comments
M020 Rocky Mountain Subalpine-High Montane Conifer Forest Macrogroup	M020 Rocky Mountain Subalpine- High Montane Conifer Forest Macrogroup	 Shared macrogroup: USNVC describes the range-wide expression of continental Rocky Mtn. subalpine forests & woodlands from northern BC to New Mexico; CNVC describes the Canadian expression of this vegetation in British Columbia and Alberta; CNVC recognizes 3 macrogroup subtypes for Canadian vegetation, reflecting variation in sub-regional prevailing climate. The subtypes overlap with several USNVC groups.
G220 Rocky Mountain Lodgepole Pine Forest & Woodland G222 Rocky Mountain Subalpine- Montane Aspen Forest & Woodland G345 Central Rocky Mountain Montane White Spruce Forest	CM020a Dry Montane Macrogroup Subtype	 This CNVC subtype probably contains elements of USNVC G220 (Pinus contorta var. latifolia), G222 (Populus tremuloides), G345 (Picea glauca): USNVC group distinctions emphasize dominant overstory species in relation to topo-edaphic and disturbance gradients; CNVC group distinctions emphasize local scale topo-edaphic, microclimate & seral variation within the climatic subtype. CNVC groups will likely combine successionally related overstory dominance on similar edaphic sites.
G219 Rocky Mountain Subalpine Dry- Mesic Spruce - Fir Forest & Woodland G220 Rocky Mountain Lodgepole Pine Forest & Woodland G221 Rocky Mountain Subalpine- Montane Limber Pine - Bristlecone Pine Woodland G223 Northern Rocky Mountain Whitebark Pine - Subalpine Larch Woodland	CM020b Dry Subalpine Macrogroup Subtype	 This CNVC subtype probably contains elements of USNVC G219 (dry <i>Picea-Abies</i>), G220 (<i>Pinus contorta</i> var. <i>latifolia</i>), G221 (<i>Pinus flexilis</i>), G223 (<i>Larix lyalli, Pinus albicaulis</i>): see comparison of group level criteria above (CM020a).
G218 Rocky Mountain Subalpine Moist Spruce - Fir Forest & Woodland	CM020c Humid Subalpine Macrogroup Subtype	This CNVC subtype probably corresponds fairly well with the Canadian expression of USNVC G218 (moist <i>Picea-Abies</i>)

4) Eastern Temperate Forests:

CNVC	Comments
CM014 Northern Temperate Hardwood -	- CNVC distinguishes "Acadian" from
Conifer Forest Macrogroup	"Laurentian" forests at the macrogroup level on the basis of vegetation patterns
CM159 Acadian Hardwood – Conifer Forest	on "zonal" sites that are driven by regional
Macrogroup	climate;
	 CNVC recognizes oak-pine forests at the group level within these bioclimatic macrogroups because, in eastern Canada, they typically develop in response to ecological processes (e.g., fire, drought) determined by edaphic conditions; USNVC treats these oak-pine forests at the macrogroup level, reflecting the combination of climate, substrate and fire regime that produce broadly distinct assemblages of both overstory and understory species.
	CM014 Northern Temperate Hardwood - Conifer Forest Macrogroup CM159 Acadian Hardwood – Conifer Forest

Supporting Information to the paper Faber-Langendoen et al. EcoVeg Approach in the Americas.

SUPPLEMENT S4. List of Vegetation Types, from Formation to Macrogroup) for the Americas.

Colloquial names are used for all vegetation types for ease of interpretation. For simplicity, national distribution is only provided at the macrogroup level. Cultural types are only well developed for the top 3 levels, and distributions have not been developed. All types are confirmed in the IVC and USNVC. Types in Canada that are confirmed in the CNVC are marked with an asterisk.

1 Forest & Woodland

1.A Tropical Forest & Woodland

1.A.1 Tropic	al Dry Forest &	Woodland				
D099	1.A.1.Ea Caribb	Caribbean-Mesoamerican Dry Forest & Woodland				
	M296	Caribbean-Mesoamerican Pine Dry Forest	BS, BZ, CR, CU, DO, GT, HN, HT, MX, NI, SV?, TC, US, XC, XD			
	M134	Caribbean Coastal Lowland Dry Forest	BS, CU, DO, HT, JM, MQ, PR, TC, TT, US, VE, VG?, VI, XD			
	M294	Caribbean Dry Limestone Forest	CU, DO, JM, PR			
	M561	Caribbean-Mesoamerican Seasonal Dry Forest	BZ, CR, GT, HN, MX, NI, PA			
	M562	Pacific Mesoamerican Seasonal Dry Forest	CR, GT, HN, MX, NI, PA, SV			
	M514	Caribbean Ruderal Dry Forest	BS, DO, KN, PR, US, VI			
D219	1.A.1.Ei Colom	bian-Venezuelan Dry Forest				
	M563	Guajiran Seasonal Dry Forest	CO, TT, VE			
	M565	Llanos Seasonal Dry Forest	CO, VE			
	M566	Tumbes Guayaquil Seasonal Dry Forest	EC, PE			
D220	1.A.1.Ej Guiana	n Dry Forest				
	M567	Central Guianan Seasonal Dry Forest	BR?, VE			
D221	1 1.A.1.Ek Brazilian-Parana Dry Forest					
	M572	Caatinga Seasonal Dry Forest	BR			
	M872	Cerradâo Sclerophyllous Woodland	BO, BR, PY			
	M570	Cerrado Seasonal Dry Forest	BO, BR			
	M568	Brazilian Atlantic Seasonal Dry Forest	BR, PY			
	M571	Parana Seasonal Dry Forest	PY			
D222	1.A.1.El Tropica	al Andean Montane Dry Forest				
	M575	Bolivian-Tucuman Seasonal Dry Forest	AR, BO			
	M574	Central Andean Seasonal Dry Forest	BO, EC, PE			
	M573	Northern Andean Seasonal Dry Forest	CO, EC, PE, VE			

1.A.2 Tropical Lowland Humid Forest

D09	1 1.A.2.Eg Carib	bean-Mesoamerican Lowland Humid Forest	
	M281	Caribbean Lowland Humid Forest	BS, CU, DO, JM, MQ, PR, TT, VE, VI, XD
	M578	Mesoamerican Lowland Humid Forest	BZ, CR, GT, HN, MX, NI, PA, SV
	M873	Mesoamerican Submontane Humid Forest	BZ, CR, GT, HN, NI, PA
D22	4 1.A.2.Eh Colon	nbian-Venezuelan Lowland Humid Forest	
	M581	Choco-Darien Humid Forest	CO, CR, EC, PA
	M582	Western Ecuadorian Humid Forest	EC
	M580	Catatumbo Magdalena Humid Forest	CO, VE
	M579	Guajiran Humid Forest	VE
	M583	Llanos Humid Forest	CO, VE
D22	5 1.A.2.Ei Guiana	an Lowland Humid Forest	
	M586	Eastern Guianan Humid Forest	GF, GY, SR
	M585	Central Guianan Humid Forest	BR, GY, VE
	M584	Western Guianan Humid Forest	CO?, VE
	M587	Orinoquian Humid Forest	GY, VE
D22	6 1.A.2.Ej Amazo	onian Lowland Humid Forest	
	M593	Central Amazon Humid Forest	BR
	M592	Northern Amazon Humid Forest	BR, CO
	M594	Southern Amazon Humid Forest	BO, BR
	M590	Southwestern Amazon Lowland Humid Forest	BO, BR, PE
	M591	Southwestern Amazon Subandean Humid Forest	BO, PE
	M588	Western Amazon Lowland Humid Forest	BR, CO, EC, PE
	M589	Western Amazon Subandean Humid Forest	CO, EC, PE
D22	7 1.A.2.Ek Brazil	ian-Parana Lowland Humid Forest	
	M597	Cerrado Humid Forest	BO, BR
	M595	Brazilian Atlantic Humid Forest	BR
	M596	Parana Humid Forest	AR, BR, PY
1.A.3 Trop	oical Montane Hu	mid Forest	
D22	8 1.A.3.Eg Caribl	bean-Mesoamerican Montane Humid Forest	
	M598	Caribbean Montane Humid Forest	CU, DO, HT, JM, KN, MQ, PR, XC, XD, XE
	M601	Mesoamerican Montane Pine-Oak Forest	BR?, GT, HN, MX, NI, SV
	M600	Mesoamerican Montane Humid Forest	CR, GT, HN, MX, NI, PA
	M602	Southern Mesoamerican Montane Humid Forest	CR, PA
D22	9 1.A.3.Eh Guian	an Montane Humid Forest	
	M604	Eastern Guianan Montane Humid Forest	BR?, GF, GY, SR, VE

	M603	Central Guianan Montane Humid Forest	BR, GY, VE
D231	1.A.3.Ej Tropica	I Andean Montane Humid Forest	
	M613	Bolivian-Tucuman Lower Montane Humid Forest	AR, BO
	M612	Bolivian-Tucuman Montane & Upper Montane Humid Forest	AR, BO
	M611	Central Andean (Yungas) Lower Montane Humid Forest	BO, CO, EC, PE
	M610	Central Andean (Yungas) Montane & Upper Montane Humid Forest	BO, PE
	M615	Eastern Subandean Ridge Montane Humid Forest	EC, PE
	M614	Moist Puna Humid Forest	BO, EC, PE
	M607	Northern Andean Lower Montane Humid Forest	CO, EC, PE, VE
	M606	Northern Andean Montane & Upper Montane Humid Forest	CO, EC, PE, VE
	M609	Northern Andean Venezuelan Coastal Ridge Forest	VE
	M608	Northern Andean Santa Marta Montane Humid Forest	
D232	1.A.3.Ek Brazilia	an-Parana Montane Humid Forest	
	M616	Brazilian Atlantic Montane Humid Forest	AR, BR
D230	1.A.3.EI Ecuado	rian Insular Montane Humid Forest	
	M605	Galapagos Montane (Scalesia) Humid Forest	EC
1.A.4 Tropic	al Flooded & Sv	wamp Forest	
D093	1.A.4.Ed Caribb	ean-Central American Flooded & Swamp Forest	
	M618	Caribbean Floodplain Forest	BZ, CU, DO, GT, HN, NI,
	M617	Caribbean Swamp Forest	PR, TT BS, CU, MQ, PR, TT, US
	M620	Mesoamerican Floodplain Forest	BZ, CO, CR, GT, HN, MX, NI, PA, SV
	M619	Mesoamerican Coastal Plain Swamp Forest	BZ, CO, CR, EC, GT, HN, NI, PA
D233	1.A.4.Ei Colomb	bian-Venezuelan Flooded & Swamp Forest	,
	M622	Choco-Darien Floodplain Forest	CO, CR, PA
	M621	Guajiran Flooded Forest	CO, VE
	M625	Guayaquil Flooded & Swamp Forest	EC, PE
	M624	Llanos Flooded & Swamp Forest	CO, VE
D234	1.A.4.Ej Guiana	n Flooded & Swamp Forest	
	M626	Guianan Riparian Forest	BR, CO, GY, VE
	M627	Guianan Swamp Forest	BR, CO, GF, GY, SR, VE
	M628	Orinoco Delta Swamp Forest	GF, GY, SR, VE
D235	1.A.4.Ek Tropica	al Andean Riparian & Flooded Forest	
-	M631	Bolivian-Tucuman Dry Valley Riparian Forest	AR, BO
	M632	Eastern Subandean Ridge Flooded Forest	PE
	M630	Central Andean Riparian Forest	AR, BO, CL, PE
	M629	Northern Andean Riparian Forest	CO, EC, PE, VE

D2	.36 1.A.4.I	1.A.4.El Amazonian Flooded & Swamp Forest			
		M640	Amazon Delta Swamp Forest	BR	
		M638	Central Amazon Floodplain Forest	BR	
		M637	Northern Amazon Floodplain Forest	BR, CO	
		M639	South-Central Amazon Floodplain Forest	BO, BR, PE	
		M636	Southern Amazon Swamp Forest	BO, BR, PE	
		M635	Southwestern Amazon Floodplain Forest	BO, BR, PE	
		M633	Western Amazon Floodplain Forest	BR, CO, EC, PE	
		M634	Western Amazon Swamp Forest	BR, CO, EC, PE	
D2		Em Brazili	an-Parana Flooded & Swamp Forest		
		M641	Brazilian Atlantic Coastal Plain Swamp Forest	BR	
		M642	Parana Floodplain Forest	AR, BR, PY	
		M646	Pantanal Floodplain Forest	BO, BR, PY	
		M643	Cerrado Floodplain Forest	BO, BR	
		M644	Beni Chiquitano Swamp Forest	ВО	
		M645	Beni Floodplain Forest	ВО	
D2	.38 1.A.4.I	En Chaco	Flooded & Swamp Forest & Woodland		
		M650	Southern Chaco Floodplain Forest & Woodland	AR	
		M647	Northern Chaco Floodplain Forest & Woodland	AR, BO, PY	
		M649	Northern Chaco Palm Swamp	AR, BO, PY	
		M648	Northern Chaco Riparian Scrub & Woodland	AR, BO, PY	
1.A.5 Ma	ngrove				
D0	04 1.A.5.U	Ua Atlantie	c-Caribbean & East Pacific Mangrove		
		M004	Eastern Pacific Mangrove	CO, CR, EC, GT, HN, MX, NI, PA, SV	
		M005	Western Atlantic & Caribbean Mangrove	BR, BS, BZ, CO, CR, CU, GF, GT, GY, HN, MQ, MX, NI, PA, PR, SR, US, VE, XA, XB, XC	
1.B Temperate	& Boreal I	Forest &	Woodland		
1.B.1 Wa	ırm Tempe	erate Fore	est & Woodland		
D2	39 1.B.1.I	Ef Chilean	Warm Temperate Forest & Woodland		
		M652	Chilean Mediterranean Sclerophyllous Forest	CL	
		M653	Chilean Mediterranean Deciduous Forest	CL	
D2	40 1.B.1.I Wood		eastern South American Warm Temperate Forest &		
		M654	Espinal Deciduous Forest & Woodland	AR, UY	
D0	06 1.B.1.I	Na Southe	astern North American Forest & Woodland		
		M007	Longleaf Pine Woodland	US	
		M885	Southeastern Coastal Plain Evergreen Oak - Mixed Hardwood	MX?, US	

		Forest	
	M008	Southern Mesic Mixed Broadleaf Forest	US
	M305	Southeastern North American Ruderal Forest	US
D007	1.B.1.Nc Califor	nian Forest & Woodland	
	M009	Californian Forest & Woodland	MX, US
	M513	Californian Ruderal Forest	MX, US
D060	1.B.1.Nd Madre	an-Balconian Forest & Woodland	
	M010	Madrean Lowland Evergreen Woodland	MX, US
	M011	Madrean Montane Forest & Woodland	MX, US
	M015	Balconian Forest & Woodland	MX?, US
1.B.2 Cool T	emperate Fore	st & Woodland	
D241	1.B.2.Ee Valdiv	an Cool Temperate Forest	
	M656	Valdivian Lower Montane Deciduous Forest	CL
	M655	Valdivian Lower Montane Evergreen Forest	AR?, CL
	M657	Valdivian Montane & Upper Montane Deciduous Forest	AR, CL
	M658	Valdivian Montane & Upper Montane Evergreen Forest	AR, CL
D242	1.B.2.Ef Magella	anian Cool Temperate Forest	
	M659	Magellanian Temperate Evergreen Forest	AR, CL
D008	1.B.2.Na Easter	n North American Forest & Woodland	
	M016	Southern & South-Central Oak - Pine Forest & Woodland	US
	M502	Appalachian-Northeastern Oak - Hardwood - Pine Forest & Woodland	CA**, US
	M883	Appalachian-Interior-Northeastern Mesic Forest	CA*, US
	M012	Central Midwest Oak Forest, Woodland & Savanna	CA*, US
	M882	Central Midwest Mesic Forest	CA, US
	M159	Laurentian-Acadian Pine - Hardwood Forest & Woodland	CA*, US
	M014	Laurentian-Acadian Mesic Hardwood - Conifer Forest	CA*, US
	M013	Eastern North American Ruderal Forest	CA, US
D194	•	Mountain Forest & Woodland	
	M022	Southern Rocky Mountain Lower Montane Forest	MX, US
	M501	Central Rocky Mountain Dry Lower Montane-Foothill Forest	CA*, US
	M500	Central Rocky Mountain Mesic Lower Montane Forest	CA*, US
	M021	Sierra Madre High Montane Forest	GT, MX
	M020	Rocky Mountain Subalpine-High Montane Conifer Forest	CA*, MX, US
	M890	Western Interior Sub-boreal Spruce - Fir Forest	CA*, US?
D010		rn North American Pinyon - Juniper Woodland & Scrub	
	M026	Intermountain Singleleaf Pinyon - Juniper Woodland	US
	M027	Southern Rocky Mountain-Colorado Plateau Two-needle	US

		Pinyon - Juniper Woodland	
D192	1.B.2.Nd Vancou	verian Forest & Woodland	
	M886	Southern Vancouverian Dry Foothill Forest & Woodland	CA*, US
	M023	Southern Vancouverian Montane-Foothill Forest	MX, US
	M024	Vancouverian Lowland & Montane Forest	CA*, US
	M025	Vancouverian Subalpine Forest	CA*, MX, US
	M405	Vancouverian Ruderal Forest	CA, US
D326	1.B.2.Ne North A	merican Great Plains Forest & Woodland	
	M151	Great Plains Forest & Woodland	CA*, US
1.B.3 Tempe	erate Flooded &	Swamp Forest	
D243	1.B.3.Eh Pampea	an Temperate Flooded & Swamp Forest	
	M661	Espinal Floodplain Forest	AR, UY
D244	1.B.3.Ei Chilean	Mediterranean Flooded & Swamp Forest	
	M662	Chilean Mediterranean & Desert Riparian & Flooded Forest	CL
D245	1.B.3.Ej Valdivia	n Temperate Flooded & Swamp Forest	
	M663	Valdivian Temperate Flooded & Swamp Forest	AR, CL
D246	1.B.3.Ek Norther	n Patagonian Flooded Forest	
	M664	Monte Floodplain Forest	AR
D011	1.B.3.Na Eastern	North American-Great Plains Flooded & Swamp Forest	
	M029	Central Hardwood Floodplain Forest	CA*, US
	M503	Central Hardwood Swamp Forest	CA*, US
	M504	Laurentian-Acadian-North Atlantic Coastal Flooded & Swamp Forest	CA*, US
	M028	Great Plains Flooded & Swamp Forest	CA*, US
	M302	Eastern North American Ruderal Flooded & Swamp Forest	CA, US
D062	1.B.3.Nb Southe	astern North American Flooded & Swamp Forest	
	M161	Pond-cypress Basin Swamp	US
	M033	Southern Coastal Plain Basin Swamp & Flatwoods	US
	M032	Southern Coastal Plain Evergreen Hardwood - Conifer Swamp	US
	M031	Southern Coastal Plain Floodplain Forest	US
	M154	Southern Great Plains Floodplain Forest & Woodland	US
	M310	Southeastern North American Ruderal Flooded & Swamp Forest	US
D195	1.B.3.Nc Rocky I	Mountain-Great Basin Montane Flooded & Swamp Forest	
	M034	Rocky Mountain-Great Basin Montane Riparian & Swamp Forest	CA*, MX, US
D013		n North American Interior Flooded Forest	
	M660	Mexican Interior Riparian Forest	MX

	M036	Interior Warm & Cool Desert Riparian Forest	MX, US
	M298	Interior West Ruderal Flooded & Swamp Forest & Woodland	MX, US
D193	1.B.3.Ng Vanco	ouverian Flooded & Swamp Forest	
	M035	Vancouverian Flooded & Swamp Forest	CA*, US
1.B.4 Boreal	Forest & Woo	dland	
D247	1.B.4.Eb Magel	lanian Antiboreal Forest	
	M667	Magellanian Subantarctic Woodland	
D014	1.B.4.Na North	American Boreal Forest & Woodland	
	M495	Eastern North American Boreal Forest	CA*, US
	M496	West-Central North American Boreal Forest	CA*, US
	M156	Alaskan-Yukon North American Boreal Forest	CA*, US
	M179	North American Boreal Subarctic & Subalpine Woodland	CA*, US
1.B.5 Boreal	Flooded & Sw	amp Forest	
		Ianian (Anti-)Boreal Flooded Woodland	
	M668	Magellanian Swamp Woodland	
D016	1.B.5.Na North	American Boreal Flooded & Swamp Forest	
	M299	North American Boreal Conifer Poor Swamp	CA*, US
	M300	North American Boreal Flooded & Rich Swamp Forest	CA*, US
2 Shrub & Herb Veg	etation		
2.A Tropical Grass		& Shrubland	
•		asland, Savanna & Shrubland	
•		bean-Mesoamerican Lowland Grassland, Savanna &	
2004	Shrubland		
	M671	Caribbean Dry Scrub	BS, CU, DO, HT, JM, PR,
	M669	Caribbean Palm Savanna	TT, US, VI, XC, XD CU
	M672	Northern Mesoamerican Pine Savanna	BZ, HN, MX, NI
	M672	Northern Mesoamerican Savanna & Shrubland	CR, GT, HN, MX, NI, PA
	M675 M515	Caribbean-Mesoamerican Lowland Ruderal Grassland &	BS, BZ, CO, CR, CU, GT,
	WIS IS	Shrubland	HN, MX, NI, PA, PR, SV,
D124	2 Δ 1 Fh Δmaz	onian Savanna & Shrubland	US
0124	M346	Central Amazon Savanna	BO, BR
	M345	Western Amazon Savanna	BO, BR, CO, PE
D126		an-Parana Lowland Grassland, Savanna & Shrubland	
2120	M684	Brazilian Atlantic Coastal Plain Savanna & Woodland	BR
	M688	Parana Upland Savanna & Shrubland	AR, PY, UY
	M685	Cerrado Savanna	BO, BR, PY
D249		bian-Venezuelan Lowland Grassland, Savanna &	

	Shrubland		
	M676	Llanos Upland Savanna	CO, VE
	M675	Guajiran Ruderal Grassland & Shrubland	CO?, VE
D250	2.A.1.Es Guiana	n Lowland & Upland Grassland, Savanna & Shrubland	
	M681	Eastern Guianan Savanna & Shrubland	GF, GY, SR
	M679	Central Guianan Savanna & Shrubland	BR, GY, VE
	M680	Western Guianan Savanna& Shrubland	CO, VE
2.A.2 Tropic	al Montane Gras	ssland & Shrubland	
D134	2.A.2.Ea Tropica	I Andean Grassland & Shrubland	
	M377	Bolivian-Tucuman Montane Grassland & Shrubland	AR, BO
	M696	Central Andean (Yungas) Upper Montane Grassland & Shrubland	BO, PE
	M375	Northern Andean Montane & Upper Montane Grassland & Shrubland	EC, PE
	M378	Moist Puna Grassland & Scrub	BO, PE
	M694	Northern Andean Paramo	CO, EC, PE, VE
	M697	Andean Montane & Upper Montane Ruderal Grassland & Shrubland	AR?, BO, CO?, EC, PE, VE
D135	2.A.2.Eb Caribbe & Shrubland	ean-Mesoamerican Montane & High Montane Grassland	
	M689	Caribbean Montane Shrubland & Grassland	PR?
	M691	Mesoamerican Montane Grassland & Shrubland	CR, MX, PA
D252	2.A.2.Ek Guiana	n Montane Grassland & Shrubland	
	M693	Tepuyan Mesic Grass & Forb Meadow	BR, GY, VE
	M692	Tepuyan Sclerophyllous Shrubland	BR?, VE
D253	2.A.2.El Braziliar	n-Parana Montane Grassland & Shrubland	
	M699	Brazilian-Parana Montane Grassland, Savanna & Forb Meadow	BR
2.A.3 Tropic		Coastal Vegetation	
D254	2.A.3.Ee Caribbe Shrubland	ean-Mesoamerican Dune & Coastal Grassland &	
	M700	Caribbean-Mesoamerican Coastal Dune & Beach	BR, BS?, CO, CR, CU, GT, HN, MX, NI, PA, PR, US, VE, XB, XC
D255	2.A.3.Ef Tropical Shrubland	Western Atlantic Dune & Coastal Grassland &	
	M702	Brazilian Atlantic Coastal Beach & Dune	BR
	M701	Eastern Guianan Coastal Rocky Shore & Beach	BR, GF, GY, SR
D256	2.A.3.Eg Tropica	I Eastern Pacific Dune & Coastal Grassland & Shrubland	
	M703	Tropical Eastern Pacific Coastal Beach & Dune	CO, CR, EC, NI, PA, SV
2.B Temperate & E	Boreal Grassland	a & Shrubland	

2.B.1 Mediterranean Scrub & Grassland

D273	2.B.1.Ei Chilean	Mediterranean Scrub, Grassland & Forb Meadow	
	M742	Central Chilean Interior Scrub	CL
	M741	Central Chilean Coastal Scrub	CL
	M743	Southern Andean Mediterranean Montane Scrub & Forb Meadow	AR, CL
D274	2.B.1.Ej Chaco-l	Espinal Scrub & Grassland	
	M744	Chaco Serrano Scrub & Grassland	AR
	M745	Monte Scrub & Grassland	AR
D327	2.B.1.Na Califor	nian Scrub & Grassland	
	M043	Californian Chaparral	MX, US
	M044	Californian Coastal Scrub	MX, US
	M045	Californian Annual & Perennial Grassland	MX?, US
	M046	Californian Ruderal Grassland, Meadow & Scrub	MX, US
2.B.2 Tempe	erate Grassland	& Shrubland	
D141	2.B.2.Ek Pampe	an Grassland & Shrubland	
	M392	Semi-Arid Pampa Grassland & Shrubland	AR
	M748	Humid Pampa Grassland & Shrubland	AR, BR, UY
D275	2.B.2.En Madrea	an Grassland & Shrubland	
D144	2.B.2.Eo Patago	nian Grassland & Shrubland	
	M749	Patagonian Dry Grassland & Shrubland	AR
	M750	Patagonian Mesic Grassland & Shrubland	AR, CL
D022	2.B.2.Na Wester	n North American Grassland & Shrubland	
	M049	Southern Rocky Mountain Montane Shrubland	US
	M048	Central Rocky Mountain Montane-Foothill Grassland & Shrubland	CA*, US
	M168	Rocky Mountain-Vancouverian Subalpine-High Montane Mesic Meadow	CA*, US
	M050	Southern Vancouverian Lowland Grassland & Shrubland	CA*, US
	M172	Northern Vancouverian Lowland-Montane Grassland & Shrubland	CA*, US
	M493	Western North American Ruderal Grassland & Shrubland	CA, US
D023	2.B.2.Nb Centra	I North American Grassland & Shrubland	
	M054	Central Lowlands Tallgrass Prairie	CA*, MX?, US
	M051	Great Plains Mixedgrass & Fescue Prairie	CA*, US
	M053	Western Great Plains Shortgrass Prairie	CA, MX?, US
	M052	Great Plains Sand Grassland & Shrubland	CA, US
	M158	Great Plains Comanchian Scrub & Open Vegetation	MX?, US

	M498	Great Plains Ruderal Grassland & Shrubland	CA, MX, US
D024	2.B.2.Nc Eastern	North American Grassland & Shrubland	
	M506	Appalachian Rocky Felsic & Mafic Scrub & Grassland	CA, US
	M509	Central Interior Acidic Scrub & Grassland	US
	M508	Central Interior Calcareous Scrub & Grassland	US
	M505	Laurentian-Acadian Acidic Rocky Scrub & Grassland	CA*, US
	M507	Laurentian-Acadian Calcareous Scrub & Grassland	CA*, US
	M123	Eastern North American Ruderal Grassland & Shrubland	CA, US
D061	2.B.2.Nd Wester	n North American Interior Chaparral	
	M094	Cool Interior Chaparral	CA?, MX, US
	M091	Warm Interior Chaparral	MX, US
D102	2.B.2.Ne Southe	astern North American Grassland & Shrubland	
	M162	Florida Peninsula Scrub & Herb	US
	M309	Southeastern Coastal Plain Patch Prairie	US
	M308	Southern Barrens & Glade	US
	M307	Southeastern Ruderal Grassland & Shrubland	MX?, US
2.B.3 Boreal	Grassland & Sh	nrubland	
D277	2.B.3.Ec Magella	inian Antiboreal Grassland & Shrubland	
	M751	Magellanian Subantarctic Shrubland & Grassland	
D025	2.B.3.Na North A	merican Boreal Grassland & Shrubland	
	M055	North American Boreal Shrubland & Grassland	CA*, US
2.B.4 Tempe	rate to Polar Sc	rub & Herb Coastal Vegetation	
D278	2.B.4.Eg Pacific	South American Dune & Coastal Grassland & Shrubland	
	M754	Chilean Mediterranean Coastal Beach, Dune & Bluff	CL
D279	2.B.4.Eh Pampea	an Dune & Coastal Grassland & Shrubland	
	M755	Atlantic Coast & La Plata Delta Beach & Dune	AR, UY
D280	2.B.4.Ei Valdivia	n Dune & Coastal Grassland & Shrubland	
	M756	Valdivian Coastal Shrubland	
D281	2.B.4.Ej Patagor	ian Dune & Coastal Grassland & Shrubland	
	M757	Patagonian Coastal Grassland & Shrubland	AR
D026	2.B.4.Na Easterr	North American Coastal Scrub & Herb Vegetation	
	M060	Eastern North American Coastal Beach & Rocky Shore	CA*, MX, US
	M057	Eastern North American Coastal Dune & Grassland	CA*, MX, US
D027	2.B.4.Nb Pacific	North American Coastal Scrub & Herb Vegetation	
	M753	Warm Pacific Coastal Beach, Dune & Bluff	MX
	M059	Pacific Coastal Beach & Dune	CA*, MX?, US
	M058	Pacific Coastal Cliff & Bluff	CA*, MX, US

	M511	North Pacific Coastal Ruderal Grassland & Shrubland	CA, MX?, US
D146	2.B.4.Nd Arctic	& Boreal Coastal Scrub & Herb Vegetation	
	M402	North American Arctic & Boreal Coastal Shore	CA*, GL?, US
2.C Shrub & Herb	Wetland		
2.C.1 Tropic	al Bog & Fen		
D257	2.C.1.Ed Caribb	ean-Mesoamerican Bog	
	M704	Mesoamerican Montane Bog	CR, PA
D259	2.C.1.Ef Guiana	n Bog	
	M706	Tepuyan Bog	BR, VE
D260	2.C.1.Eg Andea	•	
	M708	Tropical Andes Upper Montane Bog	AR, BO, CL, CO, EC, PE, VE
2.C.2 Tempe	erate to Polar Bo	og & Fen	
•		ern Andean Montane Bog	
	M758	Southern Andean Montane Bog	AR, CL
D283	2.C.2.Ec Magella	anian Bog & Fen	
	M759	Magellanian Anti-Boreal Bog & Fen	AR, CL
D029	2.C.2.Na North	American Bog & Fen	
	M876	North American Boreal & Sub-boreal Bog & Acidic Fen	CA*, US
	M877	North American Boreal & Sub-boreal Alkaline Fen	CA*, US
	M063	North Pacific Bog & Fen	CA*, US
D324	2.C.2.Nb Atlanti	c & Gulf Coastal Plain Pocosin	
	M065	Southeastern Coastal Bog & Fen	US
2.C.3 Tropic	al Freshwater N	larsh, Wet Meadow & Shrubland	
D262	2.C.3.Ef Caribbe Shrubland	ean-Mesoamerican Freshwater Marsh, Wet Meadow &	
	M710	Caribbean Freshwater Marsh, Wet Meadow & Shrubland	BS, CU, DM, DO, GD, GP, HT, JM, MQ, MS, PR, TT, US, VC, VG, VI, XA, XC, XD
	M711	Mesoamerican Freshwater Marsh, Wet Meadow & Shrubland	BZ, CO, CR, EC, GT, HN, NI, PA, SV
	M891	Caribbean-Mesoamerican Ruderal Freshwater Marsh, Wet Meadow & Shrubland	BS, CU, PR, US
D263	2.C.3.Eg Colom Shrubland	bian-Venezuelan Freshwater Marsh, Flooded Savanna &	
	M712	Colombian-Venezuelan Freshwater Marsh, Wet Meadow & Shrubland	CO, VE
	M715	Llanos Flooded Savanna	CO, VE
D264	2.C.3.Eh Guiana	an Freshwater Marsh, Wet Meadow & Shrubland	
	M717	Central Guianan Flooded Savanna	BR, GY, VE
	M718	Western Guianan Flooded Savanna & Shrubland	BR, VE

	M707	Orinoquian Floodplain Peat Meadow & Marsh	CO, GF, GY, SR, VE
	M720	Orinoquian Floodplain Marsh & Flooded Savanna	VE
D265	•	I Andean Freshwater Marsh, Wet Meadow & Shrubland	
	M863	Tropical Andean Pondshore & Wet Meadow	AR, BO, CL, CO, EC, PE, VE
	M722	Andean Puna Wet Meadow	AR, BO, CL, PE
	M721	Northern Andean Wet Meadow	CO, EC, VE
D266	2.C.3.Ej Amazor	nian Freshwater Marsh, Wet Meadow & Shrubland	
	M709	Amazon Delta Peat Marsh	BR
	M724	Amazonian-Guianan White Sand Flooded Savanna & Shrubland	BR, CO, GY, VE
	M726	Lower Amazon Wet Meadow & Shrubland	BR
	M725	Upper Amazon Wet Meadow & Shrubland	BO, BR, CO, EC, PE
D267	2.C.3.Ek Parana	-Brazilian Freshwater Marsh, Wet Meadow & Shrubland	
	M731	Caatinga Riparian Wet Meadow & Shrubland	
	M729	Pantanal Floodplain Wet Meadow & Shrubland	BO, BR, PY
	M730	Parana Floodplain Wet Meadow & Shrubland	AR?, PY
	M727	Cerrado Flooded Savanna	BR
	M728	Beni Flooded Savanna	BO
D268	2.C.3.El Chaco F	Freshwater Marsh, Flooded Savanna & Shrubland	
	M734	Eastern Chaco Marsh & Flooded Savanna	AR, PY
	M732	Chaco Riparian Marsh & Shrubland	AR, BO, PY
	M733	Southern Chaco Riparian Marsh & Shrubland	
2.C.4 Tempe	rate to Polar Fr	eshwater Marsh, Wet Meadow & Shrubland	
D284	2.C.4.Ee South / Shrubland	American Temperate Freshwater Marsh, Wet Meadow &	
	M760	Pampean Freshwater Marsh, Wet Meadow & Shrubland	AR, UY
	M864	Southern Andean Montane Freshwater Marsh & Wet Meadow	AR, CL
D031	2.C.4.Nb Wester Shrubland	rn North American Temperate & Boreal Freshwater Marsh,	Wet Meadow &
	M888	Arid West Interior Freshwater Marsh	CA, MX, US
	M075	Western North American Montane-Subalpine-Boreal Marsh, Wet Meadow & Shrubland	CA*, MX?, US
	M074	Western North American Vernal Pool	CA*, MX, US
	M073	Vancouverian Lowland Marsh, Wet Meadow & Shrubland	CA*, MX?, US
	M301	Western North American Ruderal Marsh, Wet Meadow & Shrubland	CA, US
D032	2.C.4.Nc Southw	vestern North American Warm Desert Freshwater Marsh	
	& Bosque	Warms Depart Landard Enclosed and the Market Market Co	MY LIC
	M076	Warm Desert Lowland Freshwater Marsh, Wet Meadow &	MX, US

Shrubland

D323	2.C.4.Nd Eastern Shrubland	n North American Temperate & Boreal Freshwater Marsh,	Wet Meadow &
	M061	Eastern North American Cool Temperate Seep	CA*, US
	M069	Eastern North American Marsh, Wet Meadow & Shrubland	CA*, US
	M880	Eastern North American Wet Shoreline Vegetation	CA*, US
	M881	Eastern North American Riverscour Vegetation	CA*, US
	M071	Great Plains Marsh, Wet Meadow, Shrubland & Playa	CA*, MX?, US
	M303	Eastern-Southeastern North American Ruderal Marsh, Wet Meadow & Shrubland	CA, MX, US
D322	2.C.4.Ne Atlanti	c & Gulf Coastal Marsh, Wet Meadow & Shrubland	
	M066	Atlantic & Gulf Coastal Fresh-Oligohaline Tidal Marsh	CA, MX?, US
	M067	Atlantic & Gulf Coastal Plain Wet Prairie & Marsh	CA, MX?, US
D320	2.C.4.Np Circum Meadow	npolar Arctic & Subarctic Freshwater Marsh & Wet	
	M870	North American Arctic & Subarctic Freshwater Marsh & Wet Meadow	CA*, US
2.C.5 Salt Ma	arsh		
D269	2.C.5.El Eastern	Pacific Coastal Salt Marsh	
	M737	Mesoamerican-South American Pacific Coastal Salt Marsh	BZ, CO, CR, EC, HN, MX, NI, PA
	M736	Mexican Pacific Coastal Salt Marsh	MX
D270	2.C.5.Em South	American Lowlands Interior Brackish Marsh	
	M738	Chaco-Espinal Brackish Marsh	AR, BO, PY
D271	2.C.5.En Andea	n Salt Marsh	
	M739	Central Andean Altiplano Salt Flats	AR, BO, CL, PE
D272	2.C.5.Eo South	American Pacific Desert Salt Flats	
	M740	South American Pacific Desert Salt Flats	CL
D285	2.C.5.Ep South	American Temperate Salt Marsh	
	M762	South American Temperate Interior Brackish Marsh	AR, CL
	M763	Temperate & Austral Atlantic Coastal Salt Marsh	AR, BR, UY
	M761	Southern Andean Montane Salt Marsh	AR, CL
D286	2.C.5.Eq Tempe	rate & Austral Pacific Coastal Salt Marsh	
	M764	South American Cold Pacific Coastal Salt Marsh	CL
D033	2.C.5.Na North A	American Great Plains Saline Marsh	
	M077	Great Plains Saline Wet Meadow & Marsh	CA*, MX?, US
D034	2.C.5.Nb North	American Atlantic & Gulf Coastal Salt Marsh	
	M079	North American Atlantic & Gulf Coastal Salt Marsh	CA*, MX, US
D035	2.C.5.Nc Tempe	rate & Boreal Pacific Coastal Salt Marsh	

	M081	North American Pacific Coastal Salt Marsh	CA*, MX, US
D036	2.C.5.Nd North Shrubland	American Western Interior Brackish Marsh, Playa &	
	M082	Warm & Cool Desert Alkali-Saline Marsh, Playa & Shrubland	CA*, MX, US
D187	2.C.5.Nk Arctic	Coastal Salt Marsh	
	M403	North American Arctic Tidal Salt Marsh	CA*, US
D037	2.C.5.Ue Tropic	cal Atlantic Coastal Salt Marsh	
	M735	Tropical Western Atlantic-Caribbean Salt Marsh	BR, BS, CO, CU, DO, GY, JM, KY, MQ, PR, SR, US, VE, XC
3 Desert & Semi-De	esert		
3.A Warm Desert	& Semi-Desert	Woodland, Scrub & Grassland	
	cal Thorn Wood	-	
•		bean-Northern Mesoamerican Xeromorphic Scrub &	
	M765	Caribbean-Northern Mesoamerican Xeromorphic Scrub & Woodland	GT, MX
D288		bian-Venezuelan Xeromorphic Scrub & Woodland	
	M766	Guajiran Xeromorphic Scrub & Woodland	CO, VE
	M767	Tumbesian Xeromorphic Scrub & Woodland	EC, PE
D289		ndean Valley Xeromorphic Scrub & Woodland	
	M770	Bolivian-Tucuman Xeromorphic Scrub & Woodland	AR, BO
	M769	Central Andean Xeromorphic Scrub & Woodland	AR, BO, CL, PE
	M768	Northern Andean Xeromorphic Scrub & Woodland	CO, EC, PE
D290		Xeromorphic Scrub & Woodland	
	M773	Southern Chaco Xeromorphic Scrub & Woodland	AR
	M772	Northeastern Chaco Xeromorphic Scrub & Woodland	AR, PY
	M771	Northwestern Chaco Xeromorphic Scrub & Woodland	AR, BO, PY
3.A.2 Warm	n Desert & Semi	-Desert Scrub & Grassland	
D291	3.A.2.Ek Tropic	al Andean Xeromorphic Scrub & Grassland	
	M777	Bolivian-Tucuman Interandean Xeromorphic Scrub & Grassland	AR, BO
	M776	Central Interandean Xeromorphic Scrub & Grassland	BO, PE
	M775	Northern Interandean Xeromorphic Scrub & Grassland	CO, EC, PE
	M140	Tropical Andean Xeromorphic Cliff, Scree & Other Rock Vegetation	
D292		an-Parana Xeromorphic Scrub & Grassland	
	M779	Caatinga Dense Scrub & Forb Meadow	BR
	M778	Caatinga Xeromorphic Scrub	BR
D293	3.A.2.Em Chac	o Xeromorphic Scrub, Grassland & Savanna	

	M141	Chaco Xeromorphic Cliff & Other Rock Vegetation	BO, PY
	M781	Southern Chaco Xeromorphic Scrub & Savanna	AR, PY, UY
	M780	Northern Chaco Xeromorphic Scrub & Savanna	AR, BO, PY
D294	3.A.2.En South	American Pacific Semi-Desert Scrub & Grassland	
	M784	Chilean Mediterranean Coastal Semi-Desert Scrub & Grassland	CL
	M785	Chilean Mediterranean Interior Semi-Desert Scrub & Grassland	CL
	M861	Sechura Atacama Semi-Desert Cliff & Pavement	CL, PE
	M782	Sechura Atacama Semi-Desert Riparian Scrub	CL, PE
	M783	Sechura Atacama Semi-Desert Scrub	CL, PE
D039	3.A.2.Na North A	American Warm Desert Scrub & Grassland	
	M130	Tamaulipan Scrub & Grassland	MX, US
	M086	Chihuahuan Desert Scrub	MX, US
	M087	Chihuahuan Semi-Desert Grassland	MX, US
	M088	Mojave-Sonoran Semi-Desert Scrub	MX, US
	M089	Viscaino-Baja California Desert Scrub	MX
	M117	North American Warm Semi-Desert Cliff, Scree & Rock Vegetation	MX, US
	M092	North American Warm-Desert Xeric-Riparian Scrub	MX, US
	M512	North American Warm Desert Ruderal Scrub & Grassland	MX, US
3.B Cool Semi-Des	sert Scrub & Gra	assland	
3.B.1 Cool S	emi-Desert Scr	ub & Grassland	
D318	3.B.1.Eb Andear	n Cool Semi-Desert Cliff, Scree & Other Rock Vegetation	
	M862	Andean Cool Semi-Desert Rock Vegetation	AR, BO, CL, PE
D117	3.B.1.Ed Patago	nian Cool Semi-Desert Scrub & Grassland	
	M790	Patagonian Semi-Desert Scrub	AR
D295	3.B.1.Eh Tropica	al Andean Cool Semi-Desert Scrub & Grassland	
	M787	Xeric Puna Succulent Scrub	AR, BO, CL, PE
D296	3.B.1.Ei Mediter Grassland	ranean-Southern Andean Cool Semi-Desert Scrub &	
	M788	Mediterranean Andean Cool Semi-Desert Scrub & Grassland	AR, CL
	M789	Monte Cool Semi-Desert Scrub & Grassland	AR, BO
D040	3.B.1.Ne Wester	n North American Cool Semi-Desert Scrub & Grassland	
	M171	Great Basin-Intermountain Dry Shrubland & Grassland	CA?, MX?, US
	M170	Great Basin-Intermountain Dwarf Sagebrush Steppe & Shrubland	US
	M169	Great Basin-Intermountain Tall Sagebrush Steppe & Shrubland	CA*, US
	M095	Great Basin-Intermountain Xeric-Riparian Scrub	US

	M093	Great Basin Saltbush Scrub	CA?, MX?, US
	M118	Intermountain Basins Cliff, Scree & Badland Sparse Vegetation	US
	M499	Western North American Cool Semi-Desert Ruderal Scrub & Grassland	CA, US
4 Polar & High Mont	ane Scrub, G	rassland & Barrens	
4.A Tropical High			
		e Scrub & Grassland	
•	•	al & Mediterranean Andean High Montane Scrub &	
	Grassland	C C	
	M869	Andean High Montane Cliff, Scree & Rock Vegetation	
	M794	High Andean Xeric Puna Bunch Grassland	AR, BO, CL, PE
	M793	High Andean Moist Puna Bunch Grassland	BO, PE
	M792	High Northern Andean Super-Paramo	CO, EC, PE, VE
4.B Temperate to	Polar Alpine & 1	Fundra Vegetation	
4.B.1 Tempe	erate & Boreal A	Alpine Tundra	
D299	4.B.1.Eg Southe	ern Andean High Montane Tundra	
	M795	Southern Andean Alpine Tundra	AR, CL
D300	4.B.1.Eh Magell	anian High Montane Tundra	
	M796	Magellanian Montane Tundra	AR, CL
D042	4.B.1.Na Easter	n North American Alpine Tundra	
	M131	Eastern North American Alpine Tundra	CA*, US
D043	4.B.1.Nb Weste	rn North American Alpine Tundra	
	M099	Rocky Mountain-Sierran Alpine Tundra	CA*, US
	M101	Vancouverian Alpine Tundra	CA*, US
	M404	Western Boreal Alpine Tundra	CA*, US
4.B.2 Polar	Tundra & Barre	ns	
D044	4.B.2.Xa Arctic	Tundra & Barrens	
	M175	Arctic Scree, Rock & Cliff Barrens	CA*, GL?, US
	M173	Arctic Tundra	CA*, GL?, US
5 Aquatic Vegetation	n		
5.A Saltwater Aqu	atic Vegetation		
5.A.1 Floatir	ng & Suspended	d Macroalgae Saltwater Vegetation	
5.A.2 Benthi	ic Macroalgae S	Saltwater Vegetation	
D047	-	erate Intertidal Shore	
	M104	Temperate Atlantic Intertidal Shore	CA*, US
	M106	Temperate Pacific Seaweed Intertidal Vegetation	CA*, US

D098	• ·	al Intertidal Marine Aquatic Vegetation	
	M292	Neotropical Marine Aquatic Vegetation	
		water Vegetation	
D064		erate Seagrass Aquatic Vegetation	04* 10/ 10
	M184	Temperate Pacific Seagrass Intertidal Vegetation	CA*, MX, US
	M183	Temperate Eel-grass Vegetation	BG, CA*, CN, DE, DK, DZ, EE, ES, FI, FR, GB, GL, GR, IE, IS, IT, JP, KP, KR, LT, LV, LY, MA, MX, NL, NO, PL, PT, RO, RU, SE, TN, TR, UA, US
D065	-	erate Estuarine & Inland Brackish Aquatic Vegetation	
	M186	Ditchgrass Saline Aquatic Vegetation	AU, CA*, CN, DE, DK, EE, ES, FK, FR, GB, HR, IN, JP, KR, MA, MX, RU, SE, TW, US, VU
D063	5.A.3.Xd Tropic	al Saltwater Vegetation	
	M180	Indo-Pacific & Caribbean Seagrass Vegetation	AE, AU, BS, CU, ID, IN, JM, KE, KN, MQ, MX, MY, MZ, OM, PH, PR, SA, TH, TZ, US, XB, XE, YE
5.A.4 Benthi	c Lichen Saltw	ater Vegetation	
5.B Freshwater Aq	uatic Vegetatic	on	
5.B.1 Tropic	al Freshwater A	Aquatic Vegetation	
D097	5.B.1.Ed Neotro	ppical Freshwater Aquatic Vegetation	
	M291	Neotropical Floating & Submerged Freshwater Marsh	BO, BR, BS, CO, CU, EC, PE, PR, VE, XC
	M892	Neotropical Ruderal Freshwater Aquatic Vegetation	CU, JM, MX, PR, US, XE
-		reshwater Aquatic Vegetation	
D319	5.B.2.Eb Tempe	erate South American Freshwater Aquatic Vegetation	
	M865	Temperate South American Freshwater Aquatic Vegetation	AR, UY
D049		American Freshwater Aquatic Vegetation	
	M108	Eastern North American Freshwater Aquatic Vegetation	CA*, MX?, US
	M109	Western North American Freshwater Aquatic Vegetation	CA*, MX?, US
	M871	Arctic & Northern Boreal Freshwater Aquatic Vegetation	CA*, US
	M401	North American Temperate Ruderal Aquatic Vegetation	CA, MX, US
6 Open Rock Vegeta	tion		
6.A Tropical Open	Rock Vegetatio	on	
6.A.1 Tropic	al Cliff, Scree 8	Conter Rock Vegetation	
D311	6.A.1.Ed Brazili	an-Parana Cliff, Scree & Rock Vegetation	
	M867	Brazilian-Parana Cliff, Scree & Rock Vegetation	во
D308	6.A.1.Ee Caribb	ean-Mesoamerican Cliff, Scree & Rock Vegetation	

	M868	Caribbean-Mesoamerican Cliff, Scree & Rock Vegetation		
D309 6.A.1.Ef Guianan Lowlands Cliff, Scree & Rock Vegetation				
	M852	Guianan Cliff, Scree & Rock Vegetation	GF, GY, SR	
D310	6.A.1.Eg Guiana	n Montane Cliff, Scree & Rock Vegetation		
	M851	Tepuyan Cliff, Scree & Rock Vegetation	CO, VE	
D312	6.A.1.Eh Tropical Andean Cliff, Scree & Rock Vegetation			
	M855	Bolivian-Tucuman Cliff, Scree & Rock Vegetation	AR, BO	
	M854	Central Andean (Yungas) Cliff, Scree & Rock Vegetation	BO, PE	
	M853	Northern Andean Cliff, Scree & Rock Vegetation	CO, EC	
	M856	Moist Puna Cliff, Scree & Rock Vegetation	BO, PE	
6.B Temperate & Boreal Open Rock Vegetation				
6.B.1 Temperate & Boreal Cliff, Scree & Other Rock Vegetation				
D313 6.B.1.Ef South American Temperate Cliff, Scree, Rock & Dune Vegetation				
	M857	South American Temperate Cliff, Scree, Rock & Dune Vegetation	AR, CL, UR?	
D051	D051 6.B.1.Na Eastern North American Temperate & Boreal Cliff, Scree & Rock Vegetation			
	M111	Eastern North American Cliff & Rock Vegetation	CA*, MX?, US	
	M116	Great Plains Cliff, Scree & Rock Vegetation	CA*, US	
	M115	Great Plains Badlands Vegetation	CA*, US	
D052				
	Rock Vegetation M887		CA*, MX, US	
7 Anniaultural 9 Day		Western North American Cliff, Scree & Rock Vegetation	GA , MX, 03	
7 Agricultural & Developed Vegetation				
7.A Woody Agricultural Vegetation				
7.A.1 Woody Horticultural Crop				
7.A.2 Forest Plantation & Agroforestry				
7.A.3 Woody Wetland Horticultural Crop				
7.B Herbaceous Agricultural Vegetation				
7.B.1 Row & Close Grain Crop				
7.B.2 Pasture & Hay Field Crop				
7.B.3 Herbaceous Horticultural Crop				
7.B.4 Fallow Field & Weed Vegetation				
7.B.5 Herbaceous Wetland Crop				
7.C Herbaceous & Woody Developed Vegetation				
7.C.1 Lawn, Garden & Recreational Vegetation				
•	7.C.2 Other Developed Vegetation			
1.0.2 Other Developed vegetation				

7.C.3 Developed Wetland Vegetation 7.D Agricultural & Developed Aquatic Vegetation 7.D.1 Agricultural Aquatic Vegetation 7.D.2 Developed Aquatic Vegetation